
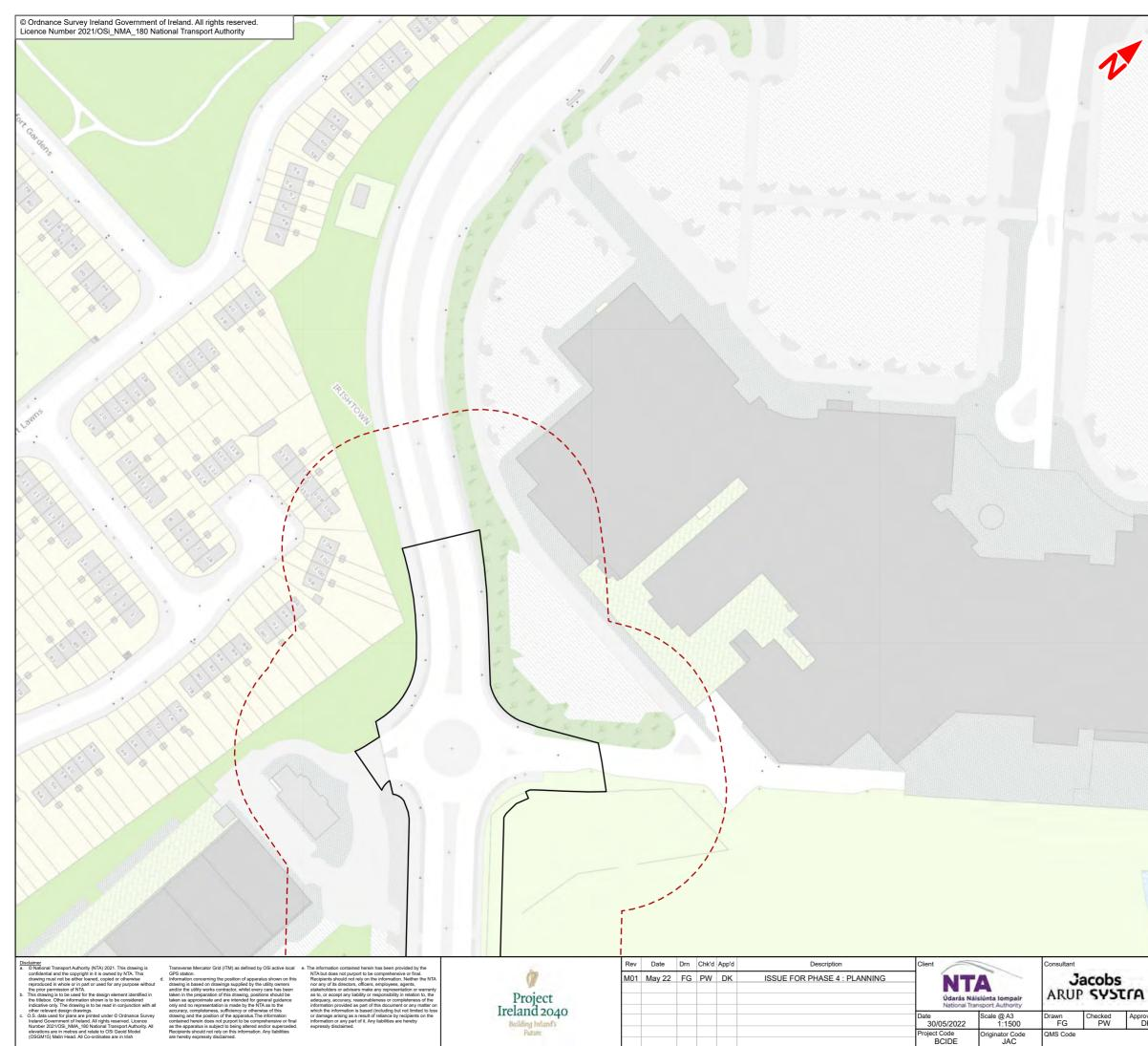
16.1 Architectural Heritage

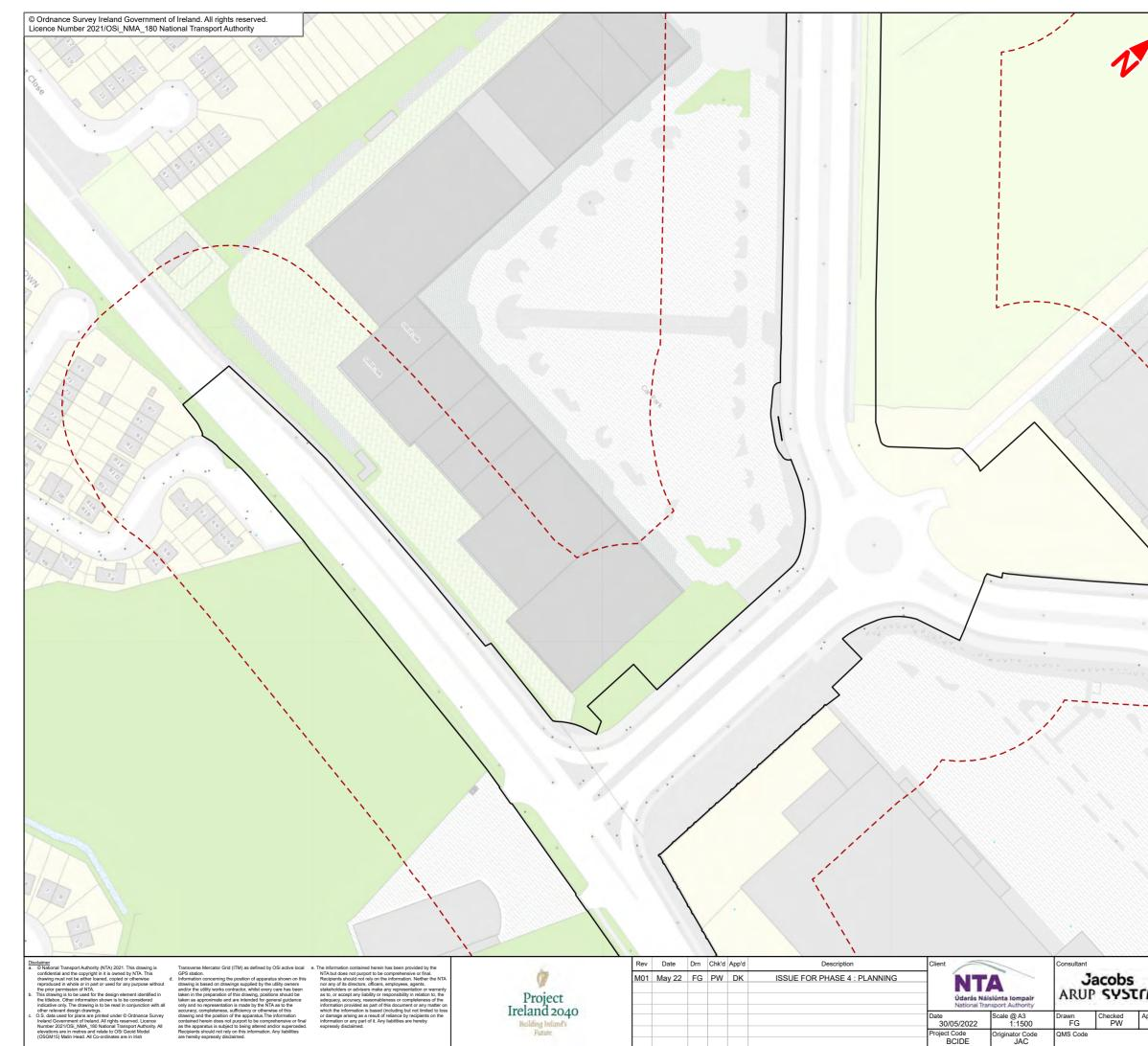




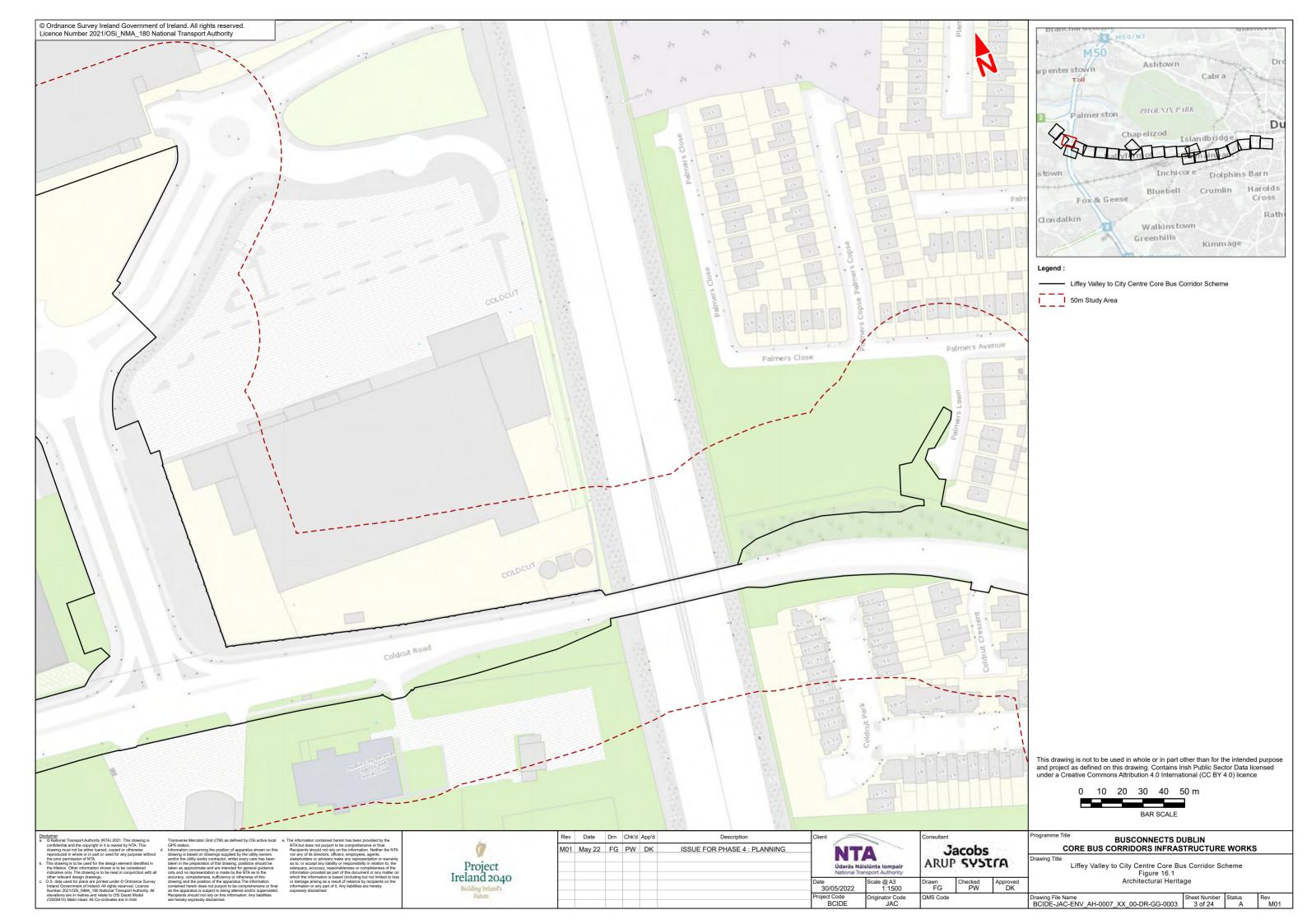


0 M50 Ashtown rp enter stown Cabra Toll Palmerston PHOENIX PARK 2 Du AP. Chap elizod Islan db ridg Π STIMIT? Inchicore Dolphins Barn town Bluebell Crumlin Harolds Cross Fox & Geese Rath Clondalkin Walkinstown Greenhills Kimmage Legend : Liffey Valley to City Centre Core Bus Corridor Scheme 50m Study Area This drawing is not to be used in whole or in part other than for the intended purpose and project as defined on this drawing. Contains Irish Public Sector Data licensed under a Creative Commons Attribution 4.0 International (CC BY 4.0) licence 0 10 20 30 40 50 m BAR SCALE Programme Title Title BUSCONNECTS DUBLIN CORE BUS CORRIDORS INFRASTRUCTURE WORKS Drawing Title Liffey Valley to City Centre Core Bus Corridor Scheme Figure 16.1 Architectural Heritage Approved DK

_	BCIDE-JAC-EINV_AH-0007_AA_00-DR-GG-0001	10124	A	IVIU I
	BCIDE-JAC-ENV AH-0007 XX 00-DR-GG-0001	1 of 24		M01
	Drawing File Name	Sheet Number	Status	Rev

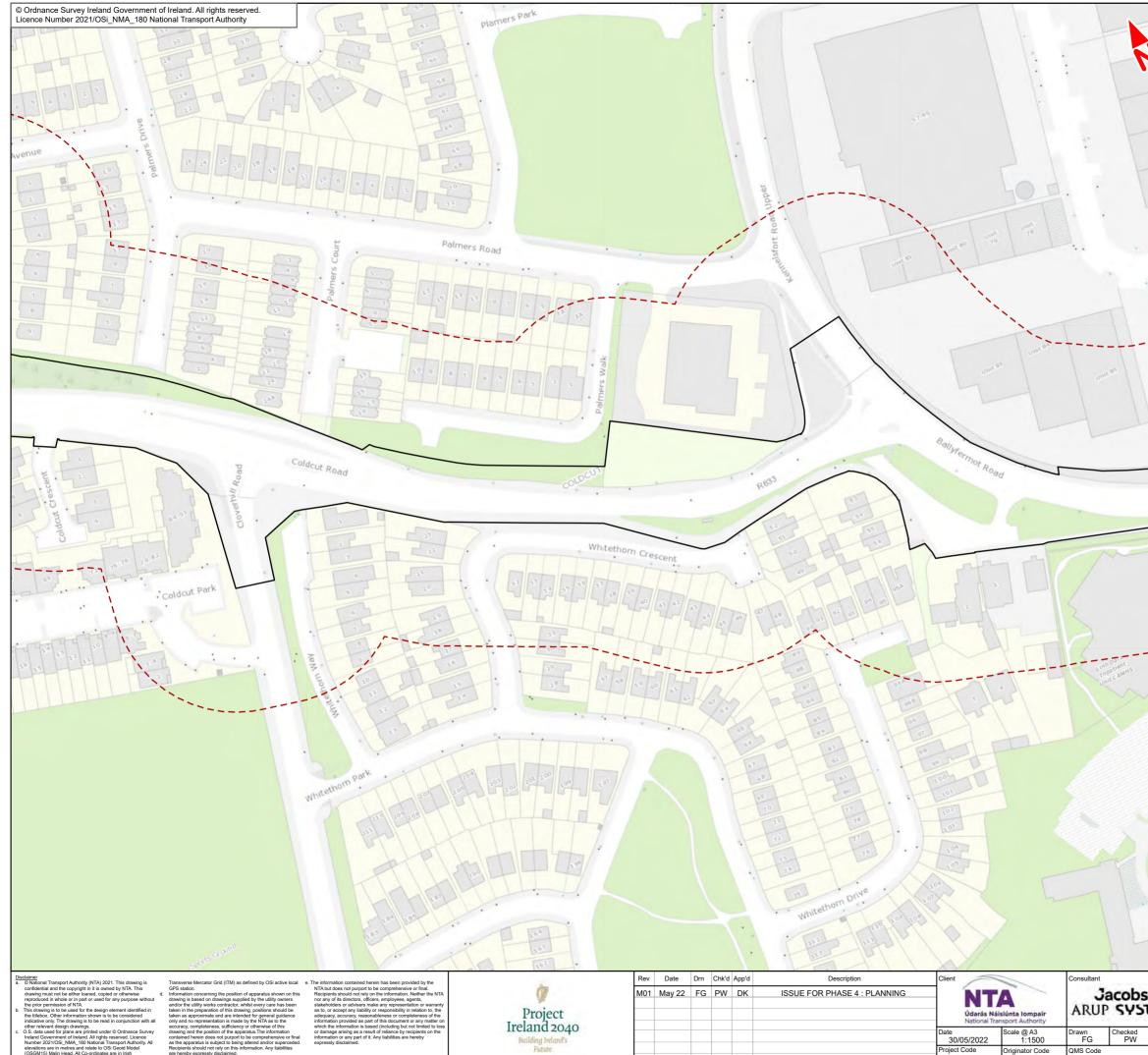


	M50 M50 Ashtown Dro Toll PilOENIX PIRK Chapelizod Islandbridge Stown Inchicor e Dolphins Barn
1	Fox & Geese Bluebell Crumlin Harolds Cross
/ ,	Clondalkin Walkinstown Rath
1	Greenhills Kimmage
	Legend :
/	Liffey Valley to City Centre Core Bus Corridor Scheme
\sum	
\mathcal{L}	
Ϋ́́Ϋ́́Υ	
	This drawing is not to be used in whole or in part other than for the intended purpose and project as defined on this drawing. Contains Irish Public Sector Data licensed under a Creative Commons Attribution 4.0 International (CC BY 4.0) licence
	0 10 20 30 40 50 m
	BAR SCALE
	Programme Title BUSCONNECTS DUBLIN CORE BUS CORRIDORS INFRASTRUCTURE WORKS
A	Drawing Title Liffey Valley to City Centre Core Bus Corridor Scheme Figure 16.1
Approved DK	Architectural Heritage Drawing File Name Sheet Number Status Rev
	BCIDE-JAC-ENV_AH-0007_XX_00-DR-GG-0002 2 of 24 A M01





41	Branchard Ground Brancon
	M50
1-	Drd
	Toll Cabra
14	
	2 Palmer ston PHOENIX PARK
	Du
11.	Chap elizod Islan dbridge
1	A THE PLANE
1 200	stown Inchicore Dolphins Barn
14	Bluebell Crumlin Harolds
	Fox& Geese Cross
- /2	Condalkin Rath
7/	Walkins town Greenhills
	Kimmage
1	Legend :
	Liffey Valley to City Centre Core Bus Corridor Scheme
	50m Study Area
	·
λ	
~ \·	
10 >	
/1st all	
Alle	
5/7	
X	
1 Jun	
145	
$\langle \times \rangle$	
N.X.	
>	
N	
X	
10H	
11	
	This drawing is not to be used in wheth an in part other than the interval of
	This drawing is not to be used in whole or in part other than for the intended purpose and project as defined on this drawing. Contains Irish Public Sector Data licensed under a Creative Commons Attribution 4.0 International (CC BY 4.0) licence
	0 10 20 30 40 50 m
	BAR SCALE
	Programme Title DUDCONNECTO DUDUN
-	BUSCONNECTS DUBLIN CORE BUS CORRIDORS INFRASTRUCTURE WORKS
TTA	Drawing Title Liffey Valley to City Centre Core Bus Corridor Scheme
Approved	Figure 16.1 Architectural Heritage
DK	Drawing File Name Sheet Number Status Rev
	BCIDE-JAC-ENV_AH-0007_XX_00-DR-GG-0004 4 of 24 A M01



accuracy, co drawing and contained he as the appar nce Survey

Image: State of the state	SHEATH
Importer stown Antown Cara Parmer stown Inchor or Deprinter Total Control Blacebell Curunin Fox & Gees Blacebell Curunin Fox Bardy Para Blacebell Curunin Bardy Para Blacebell Cu	1
Importer stown Ashtown Cara Parmer ston PIDE NA PUKA Piperartia PIDE NA PUKA	
Image: state particular state processor and state particular state partin state partin state particular state particular state p	Dro
	S.V
	- AL
	Y
Image: State of the second	24
Image: State of the second	Du
For & Geese Binebell Crumin Walkinstown Greenhills Kinmage Legen! Life y valley to City Centre Core Bus Corridor Scheme Dom Study Area Som Study Area	
For & Geese Binebell Crumin Walkinstown Greenhills Kinmage Legen! Life y valley to City Centre Core Bus Corridor Scheme Dom Study Area Som Study Area	
For & Gees Busbell Crumin Walkinstom Cremin Kimmage Legen! Effet value to City Centre Core Bus Conidor Scheme Image: Son Study Area	Barn
For & Gees Walkinstown Greenhills Legent : If y Valley to City Centre Core Bus Corridor Scheme Image: Image: Image: Som Study Area	Harolds
Image: Image: Light: Image: Image: Image: <td< th=""><th>Cross</th></td<>	Cross
Creentills Rumade Ligent : Life y Valley to City Centre Core Bus Corridor Scheme Dom Study Area Dom Study Area	Rath
Legent: they value to City Centre Core Bus Corridor Scheme Som Study Area The drawing is not to be used in whole or in part other hang for the infert during in protects as defined on this drawing. Contains links Public Sector Data and the infert during in the be used in whole or in part other hang for the infert during in the contains links Public Sector Data and the infert during in the be used in whole or in part other hang for the infert during in the be used in whole or in part other hang to the infert during in the be used in whole or in part other hang to the infert during in the be used in whole or in part other hang to the infert during in the be used in whole or in part other hang to the infert during in the bet used in whole or in part other hang to the infert during in the bet used in whole or in part other hang to the infert during in the bet used in whole or in part other hang to the infert during in the bet used in whole or in part other hang to the infert during in the bet used in whole or in part other hang to the infert during in the bet used in whole or in part other hang to the infert during in the bet used in the during in the during in the bet used in the during in t	
Legent: Lifey Valley to City Centre Core Bus Corridor Scheme 5 0m Study Area	$1 \leq 1$
Lifey Valley to City Centre Core Bus Corridor Scheme 50m Study Area	
Som Study Area Image:	
Som Study Area Image:	
This drawing is not to be used in whole or in part other than for the international (CC BY 4.0) licent of project as defined on this drawing. Contains firsh Public Sector Data inder a Creative Commons Attribution 4.0 International (CC BY 4.0) licent during a creative Commons Attribution 4.0 International (CC BY 4.0) licent during a creative Commons Attribution 4.0 International (CC BY 4.0) licent during a creative Commons Attribution 4.0 International (CC BY 4.0) licent during a creative Commons Attribution 4.0 International (CC BY 4.0) licent during a creative Commons Attribution 4.0 International (CC BY 4.0) licent during a creative Commons Attribution 4.0 International (CC BY 4.0) licent during a creative Commons Attribution 4.0 International (CC BY 4.0) licent during a creative Commons Attribution 4.0 International (CC BY 4.0) licent during a creative Commons Attribution 4.0 International (CC BY 4.0) licent during a creative Commons Attribution 4.0 International (CC BY 4.0) licent during a creative Commons Attribution 4.0 International (CC BY 4.0) licent during a creative Commons Attribution 4.0 International (CC BY 4.0) licent during a creative Commons Attribution 4.0 International (CC BY 4.0) licent during a creative Commons Attribution 4.0 International (CC BY 4.0) licent during a creative Commons Attribution 4.0 International (CC BY 4.0) licent during a creative Commons Attribution 4.0 International (CC BY 4.0) licent during a creative Commons Attribution 4.0 International (CC BY 4.0) licent during a creative Commons Attribution 4.0 International (CC BY 4.0) licent during a creative Commons Attribution 4.0 International (CC BY 4.0) licent during a creative Common attribution 4.0 International (CC BY 4.0) licent during a creative common attribution 4.0 International (CC BY 4.0) licent during a creative common attribution 4.0 International (CC BY 4.0) licent during a creative common attribution 4.0 International (CC BY 4.0) licent during a creative common attribution 4.0 International (CC BY 4.0) licent d	
The drawing is not to be used in whole or in part other than for the interd diproject as defined on this drawing. Contains linish Public Sector Data under a Creative Commons Attribution 4.0 International (CC BY 4.0) Icon Location 1.0 International (CC BY 4.0) Icon	
and project as defined on this drawing. Contains Irish Public Sector Data under a Creative Commons Attribution 4.0 International (CC BY 4.0) licen 0 10 20 30 40 50 m BAR SCALE Programme Title BUSCONNECTS DUBLIN	
and project as defined on this drawing. Contains Irish Public Sector Data under a Creative Commons Attribution 4.0 International (CC BY 4.0) licen 0 10 20 30 40 50 m BAR SCALE Programme Title BUSCONNECTS DUBLIN	
and project as defined on this drawing. Contains Irish Public Sector Data under a Creative Commons Attribution 4.0 International (CC BY 4.0) licen 0 10 20 30 40 50 m BAR SCALE Programme Title BUSCONNECTS DUBLIN	
and project as defined on this drawing. Contains Irish Public Sector Data under a Creative Commons Attribution 4.0 International (CC BY 4.0) licen 0 10 20 30 40 50 m BAR SCALE Programme Title BUSCONNECTS DUBLIN	
and project as defined on this drawing. Contains Irish Public Sector Data under a Creative Commons Attribution 4.0 International (CC BY 4.0) licen 0 10 20 30 40 50 m BAR SCALE Programme Title BUSCONNECTS DUBLIN	
and project as defined on this drawing. Contains Irish Public Sector Data under a Creative Commons Attribution 4.0 International (CC BY 4.0) licen 0 10 20 30 40 50 m BAR SCALE Programme Title BUSCONNECTS DUBLIN	
and project as defined on this drawing. Contains Irish Public Sector Data under a Creative Commons Attribution 4.0 International (CC BY 4.0) licen 0 10 20 30 40 50 m BAR SCALE Programme Title BUSCONNECTS DUBLIN	
and project as defined on this drawing. Contains Irish Public Sector Data under a Creative Commons Attribution 4.0 International (CC BY 4.0) licen 0 10 20 30 40 50 m BAR SCALE Programme Title BUSCONNECTS DUBLIN	
and project as defined on this drawing. Contains Irish Public Sector Data under a Creative Commons Attribution 4.0 International (CC BY 4.0) licen 0 10 20 30 40 50 m BAR SCALE Programme Title BUSCONNECTS DUBLIN	
and project as defined on this drawing. Contains Irish Public Sector Data under a Creative Commons Attribution 4.0 International (CC BY 4.0) licen 0 10 20 30 40 50 m BAR SCALE Programme Title BUSCONNECTS DUBLIN	
and project as defined on this drawing. Contains Irish Public Sector Data under a Creative Commons Attribution 4.0 International (CC BY 4.0) licen 0 10 20 30 40 50 m BAR SCALE Programme Title BUSCONNECTS DUBLIN	
and project as defined on this drawing. Contains Irish Public Sector Data under a Creative Commons Attribution 4.0 International (CC BY 4.0) licen 0 10 20 30 40 50 m BAR SCALE Programme Title BUSCONNECTS DUBLIN	
and project as defined on this drawing. Contains Irish Public Sector Data under a Creative Commons Attribution 4.0 International (CC BY 4.0) licen 0 10 20 30 40 50 m BAR SCALE Programme Title BUSCONNECTS DUBLIN	
and project as defined on this drawing. Contains Irish Public Sector Data under a Creative Commons Attribution 4.0 International (CC BY 4.0) licen 0 10 20 30 40 50 m BAR SCALE Programme Title BUSCONNECTS DUBLIN	
and project as defined on this drawing. Contains Irish Public Sector Data under a Creative Commons Attribution 4.0 International (CC BY 4.0) licen 0 10 20 30 40 50 m BAR SCALE Programme Title BUSCONNECTS DUBLIN	
and project as defined on this drawing. Contains Irish Public Sector Data under a Creative Commons Attribution 4.0 International (CC BY 4.0) licen 0 10 20 30 40 50 m BAR SCALE Programme Title BUSCONNECTS DUBLIN	
and project as defined on this drawing. Contains Irish Public Sector Data under a Creative Commons Attribution 4.0 International (CC BY 4.0) licen 0 10 20 30 40 50 m BAR SCALE Programme Title BUSCONNECTS DUBLIN	
and project as defined on this drawing. Contains Irish Public Sector Data under a Creative Commons Attribution 4.0 International (CC BY 4.0) licen 0 10 20 30 40 50 m BAR SCALE Programme Title BUSCONNECTS DUBLIN	
and project as defined on this drawing. Contains Irish Public Sector Data under a Creative Commons Attribution 4.0 International (CC BY 4.0) licen 0 10 20 30 40 50 m BAR SCALE Programme Title BUSCONNECTS DUBLIN	
and project as defined on this drawing. Contains Irish Public Sector Data under a Creative Commons Attribution 4.0 International (CC BY 4.0) licen 0 10 20 30 40 50 m BAR SCALE Programme Title BUSCONNECTS DUBLIN	
and project as defined on this drawing. Contains Irish Public Sector Data under a Creative Commons Attribution 4.0 International (CC BY 4.0) licen 0 10 20 30 40 50 m BAR SCALE Programme Title BUSCONNECTS DUBLIN	
and project as defined on this drawing. Contains Irish Public Sector Data under a Creative Commons Attribution 4.0 International (CC BY 4.0) licen 0 10 20 30 40 50 m BAR SCALE Programme Title BUSCONNECTS DUBLIN	
and project as defined on this drawing. Contains Irish Public Sector Data under a Creative Commons Attribution 4.0 International (CC BY 4.0) licen 0 10 20 30 40 50 m BAR SCALE Programme Title BUSCONNECTS DUBLIN	
and project as defined on this drawing. Contains Irish Public Sector Data under a Creative Commons Attribution 4.0 International (CC BY 4.0) licen 0 10 20 30 40 50 m BAR SCALE Programme Title BUSCONNECTS DUBLIN	
and project as defined on this drawing. Contains Irish Public Sector Data under a Creative Commons Attribution 4.0 International (CC BY 4.0) licen 0 10 20 30 40 50 m BAR SCALE Programme Title BUSCONNECTS DUBLIN	
and project as defined on this drawing. Contains Irish Public Sector Data under a Creative Commons Attribution 4.0 International (CC BY 4.0) licen 0 10 20 30 40 50 m BAR SCALE Programme Title BUSCONNECTS DUBLIN	
and project as defined on this drawing. Contains Irish Public Sector Data under a Creative Commons Attribution 4.0 International (CC BY 4.0) licen 0 10 20 30 40 50 m BAR SCALE Programme Title BUSCONNECTS DUBLIN	
and project as defined on this drawing. Contains Irish Public Sector Data under a Creative Commons Attribution 4.0 International (CC BY 4.0) licen 0 10 20 30 40 50 m BAR SCALE Programme Title BUSCONNECTS DUBLIN	
and project as defined on this drawing. Contains Irish Public Sector Data under a Creative Commons Attribution 4.0 International (CC BY 4.0) licen 0 10 20 30 40 50 m BAR SCALE Programme Title BUSCONNECTS DUBLIN	
and project as defined on this drawing. Contains Irish Public Sector Data under a Creative Commons Attribution 4.0 International (CC BY 4.0) licen 0 10 20 30 40 50 m BAR SCALE Programme Title BUSCONNECTS DUBLIN	
and project as defined on this drawing. Contains Irish Public Sector Data under a Creative Commons Attribution 4.0 International (CC BY 4.0) licen 0 10 20 30 40 50 m BAR SCALE Programme Title BUSCONNECTS DUBLIN	
under a Creative Commons Attribution 4.0 International (CC BY 4.0) licen 0 10 20 30 40 50 m BAR SCALE Programme Title BUSCONNECTS DUBLIN	ed purpose
BAR SCALE Programme Title BUSCONNECTS DUBLIN	ce
BAR SCALE Programme Title BUSCONNECTS DUBLIN	
BAR SCALE Programme Title BUSCONNECTS DUBLIN	
BUSCONNECTS DUBLIN	
BUSCONNECTS DUBLIN	
	s
Drawing Title	
Figure 16.1	
Approved Architectural Heritage DK	
Drawing File Name BCIDE-JAC-ENV_AH-0007_XX_00-DR-GG-0005 5 of 24 A	Rev

QMS Code

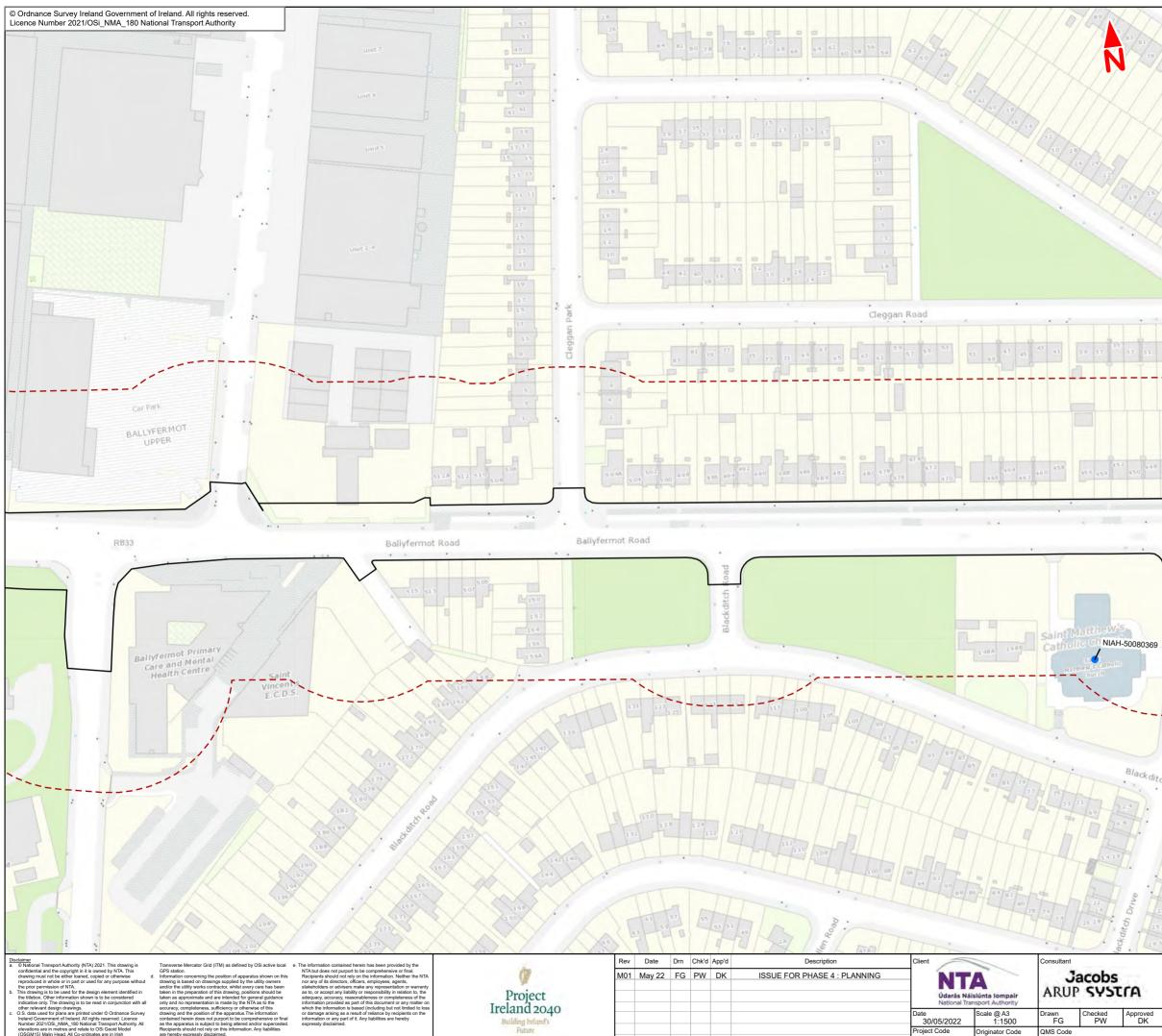
Driginator Code JAC

ect Code BCIDE



	Blanchardsteen, MSO/N3
N	M50 Ashtown Dro
	Toll
	2 Palmerston PHOENIX PIRK DU Chapelizod Tslandbridge
	Summer
	stown Inchicore Dolphins Barn Harolds Fox & Geese Bluebell Crumlin Harolds Cross
	Condalkin Walkinstown Rath
1	Greenhills Kimmage
	Legend : Liffey Valley to City Centre Core Bus Corridor Scheme
	 50m Study Area National Inventory of Architectural Heritage (NIAH)
*	
H	This drawing is not to be used in whole or in part other than for the intended purpose and project as defined on this drawing. Contains Irish Public Sector Data licensed
	under a Creative Commons Attribution 4.0 International (CC BY 4.0) licence
	BAR SCALE
s STrA	Programme Title BUSCONNECTS DUBLIN CORE BUS CORRIDORS INFRASTRUCTURE WORKS Drawing Title
Approved DK	Liffey Valley to City Centre Core Bus Corridor Scheme Figure 16.1 Architectural Heritage

Drawing File Name Sheet Number Status Rev BCIDE-JAC-ENV_AH-0007_XX_00-DR-GG-0006 6 of 24 A M01			
		Status A	



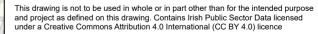
5/ //
las Int
/83/
/81/
7/ / 7
1 20 /
1 1211
~ //
/ / /
1. 7. / /
/ / ~
/ / /
A / /
\sim /
γ / \rangle
$\gamma /)$
7/1
7//
2//
Toll
10
20 10
20/10
20 10
20 10
2 2
20 10 10
20 10 10
20 18 10
20 10 10
3 13 14
20 10 10
20 10 10
20 10 14
20 10 10
20 10 10
12 10 13
20,10,10
20 10 14
10 10 14
10 10 14
10 10 14
10 10 10

Blanchardscon	50/N3	0	lastication
mp enter stown Toll	Ashtown	Cabra	Dre
Charles -			
stown	Inchicor	e Dolphin	s Barn
Fox & Gees	Bluebell	Crumlin	Harolds Cross
Clondalkin	1570	33.	Rath
	Walkinstown Greenhills	Kimmage	X

Legend :



- Liffey Valley to City Centre Core Bus Corridor Scheme 50m Study Area National Inventory of Architectural Heritage (NIAH)





Programme Title

Drawing Title

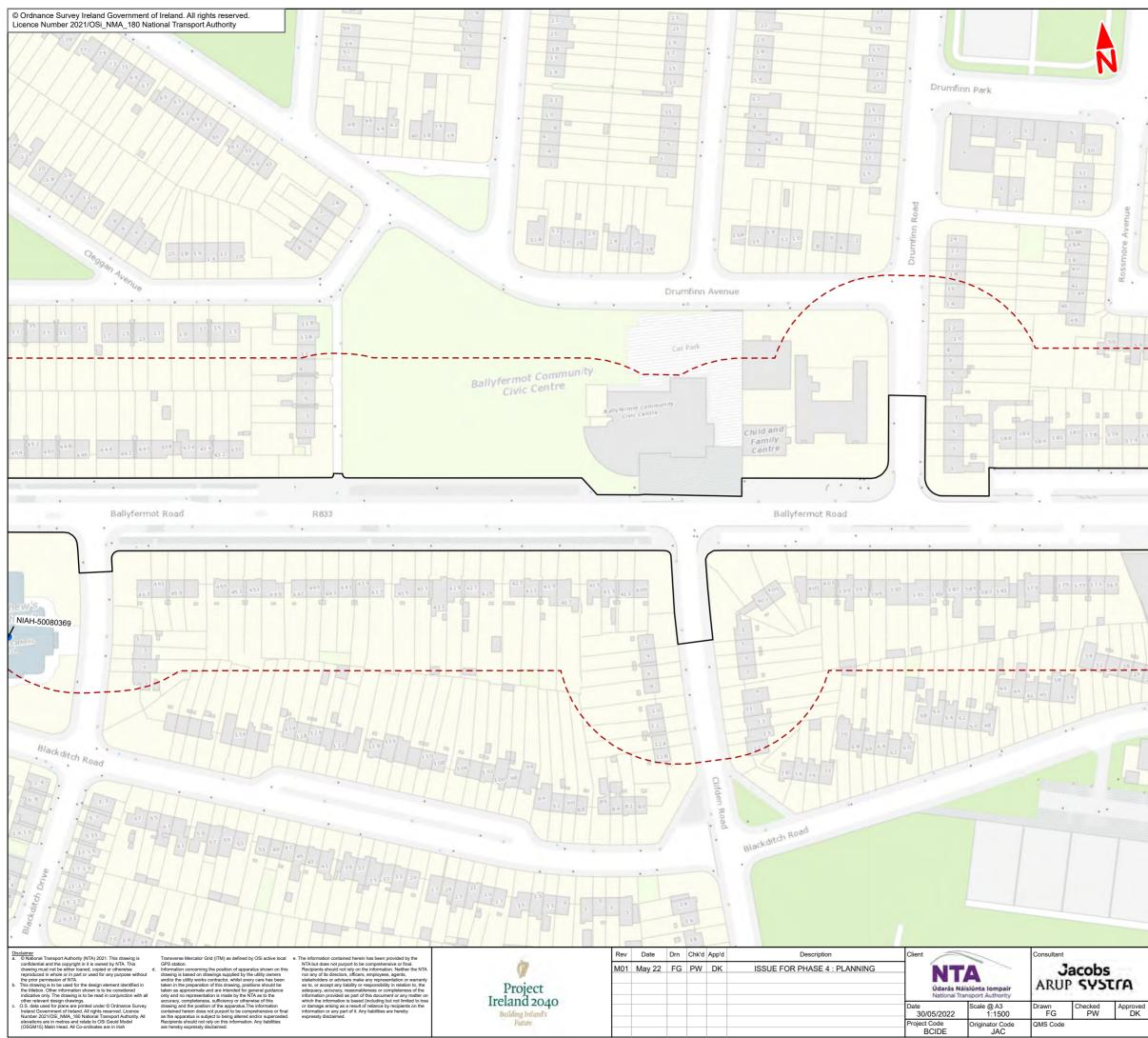
QMS Code

Driginator Code JAC

ect Code BCIDE

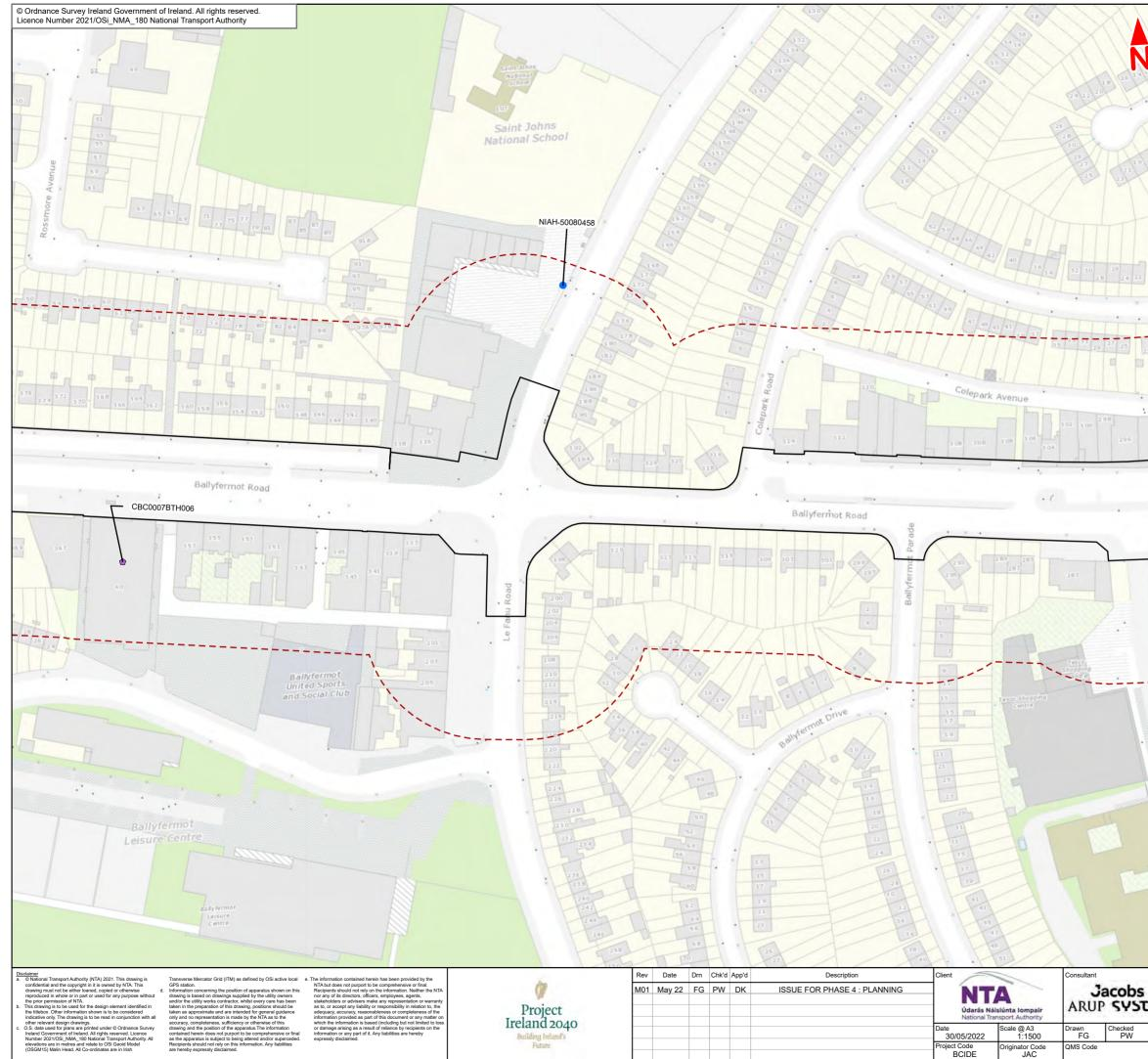
Title BUSCONNECTS DUBLIN CORE BUS CORRIDORS INFRASTRUCTURE WORKS

	Drawing File Name	Sheet Number	Status	Rev
	BCIDE-JAC-ENV_AH-0007_XX_00-DR-GG-0007	7 of 24	A	M01
_				



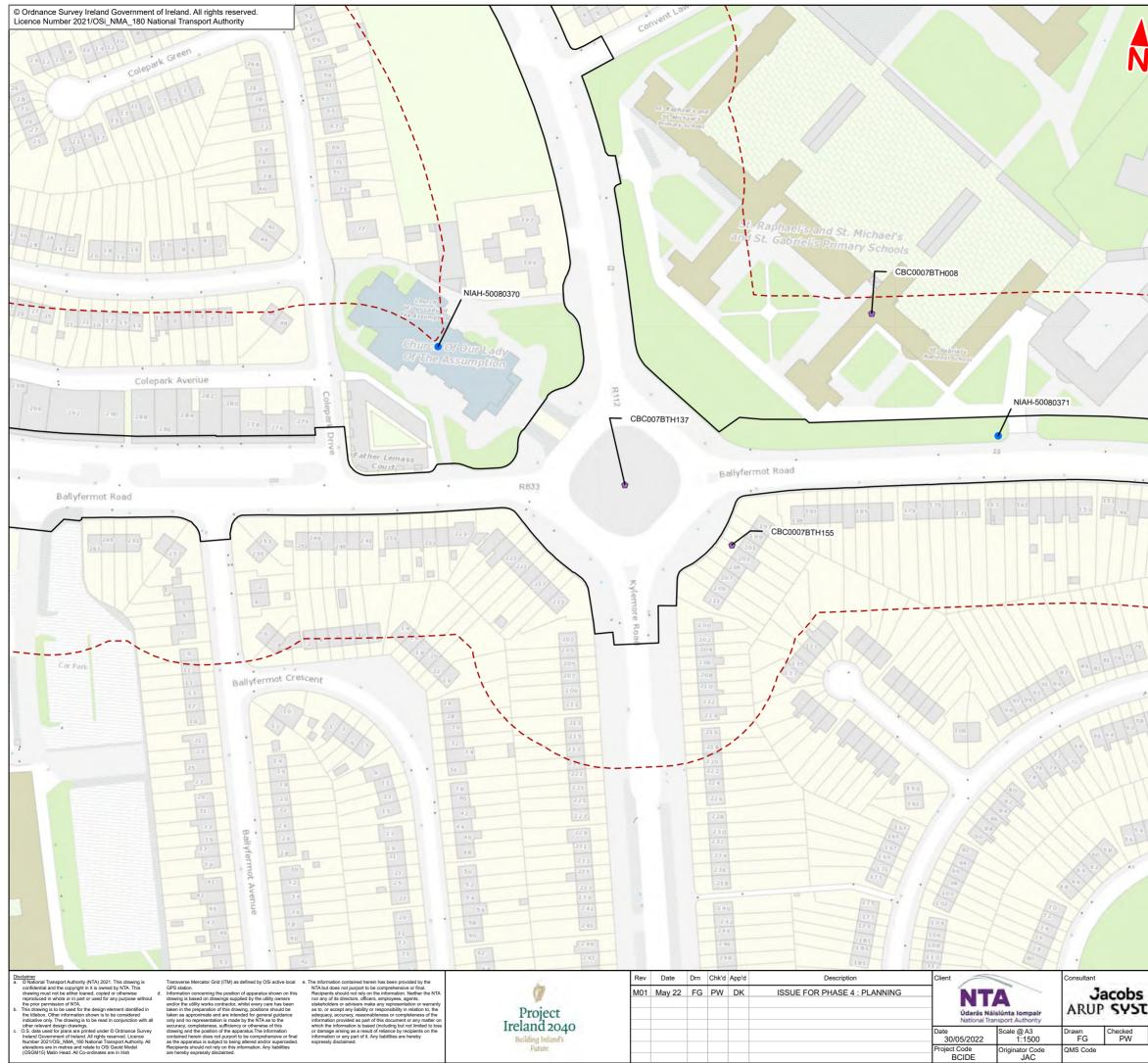
Rossmore Avenue	Dialicinal decomendations M50 Ashtown Tal Palmer ston PHOE NIX PURK Chap elizod Chap elizod Chap elizod Chap elizod Stown Fox& Geese Condalkin Chap elizod Chap elizod Cross Cross Cross Cross Cross Cross
Ro.	Tallounder Frei
	Legend : Liffey Valley to City Centre Core Bus Corridor Scheme 50m Study Area National Inventory of Architectural Heritage (NIAH)
76 37.4 372	
• *	
6.9 3.0	
2 ⁸ 2 ⁶ 2 ⁶ 2 ⁴	
Ĩ.	
	This drawing is not to be used in whole or in part other than for the intended purpose and project as defined on this drawing. Contains Irish Public Sector Data licensed under a Creative Commons Attribution 4.0 International (CC BY 4.0) licence 0 10 20 30 40 50 m
	BAR SCALE
ITA	Programme Title BUSCONNECTS DUBLIN CORE BUS CORRIDORS INFRASTRUCTURE WORKS Drawing Title Liffey Valley to City Centre Core Bus Corridor Scheme

Drawing File Name BCIDE-JAC-ENV_AH-0007_XX_00-DR-GG-0008	Status A	Rev M01



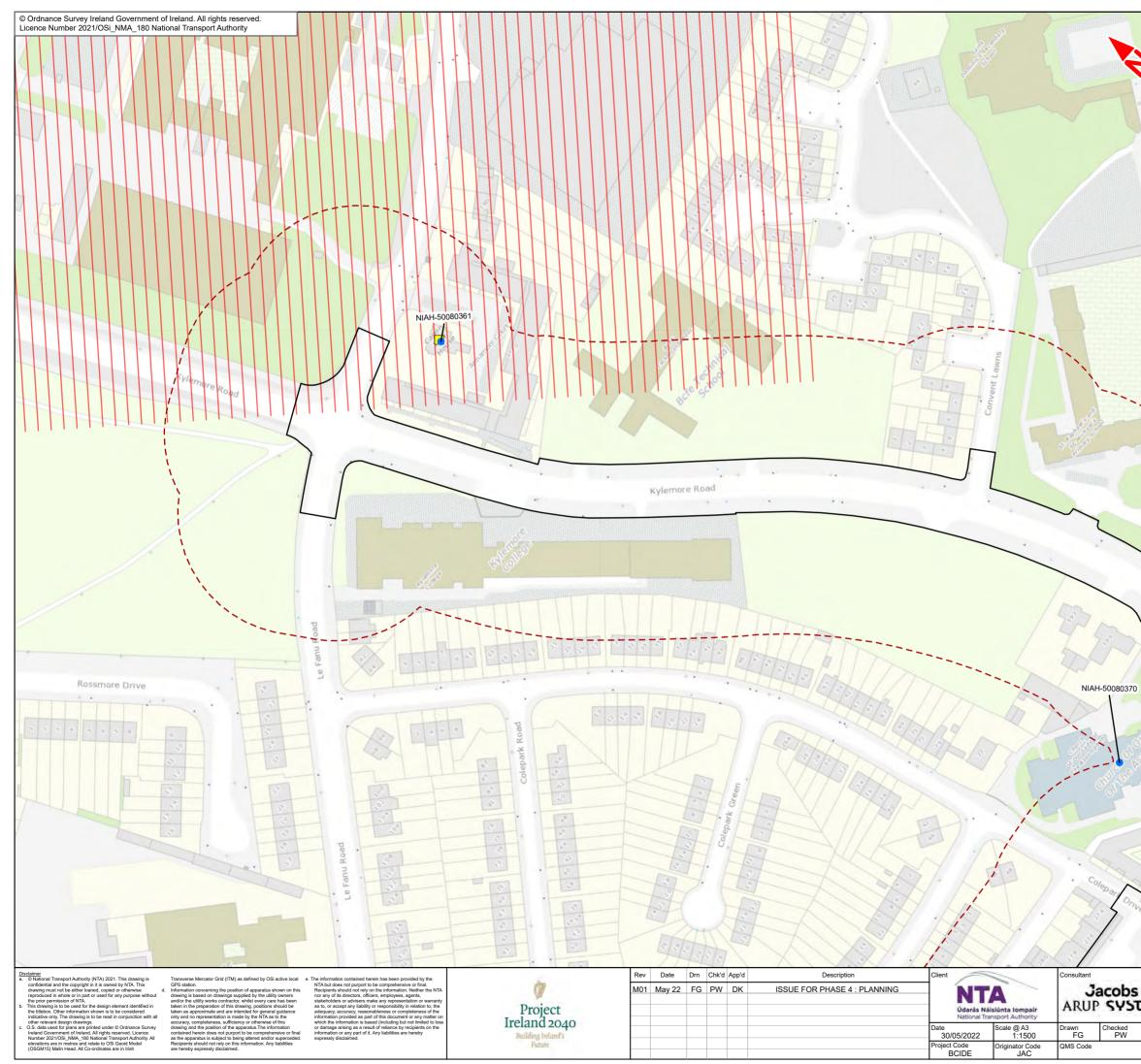
	Blanchardsteen
$ \downarrow $	M50
- 8	Ashtown Dro
	Toll Cabra
ColeP	
T	Palmer ston PHOENIX PARK
13	Chapelizod Lalandbildge
125	The stand islandbridge
4//	CALL MILLER
	stown Inchicore Dolphins Barn
ATT	Fox & Geese Bluebell Crumlin Harolds Cross
	Gondalkin Rath
	Walkinstown
18	Greenhills Kimmage
20	Legend :
	Liffey Valley to City Centre Core Bus Corridor Scheme
	50m Study Area
23 21 19 17	Architectural Heritage Sites
	 National Inventory of Architectural Heritage (NIAH)
LLL	
:	
292	
Ballyfer	
Baily	
E.	
	This drawing is not to be used in whole or in part other than for the intended purpose
	and project as defined on this drawing. Contains Irish Public Sector Data licensed under a Creative Commons Attribution 4.0 International (CC BY 4.0) licence
	0 10 20 30 40 50 m
	BAR SCALE
	Programme Title
6.7.7	CORE BUS CORRIDORS INFRASTRUCTURE WORKS
Tra	Drawing Title Liffey Valley to City Centre Core Bus Corridor Scheme Figure 16.1
Approved DK	Architectural Heritage
-	

BCIDE-JAC-ENV_AH-0007_XX_00-DR-GG-0009	9 of 24	A	M01
	Sheet Number	Status	Rev

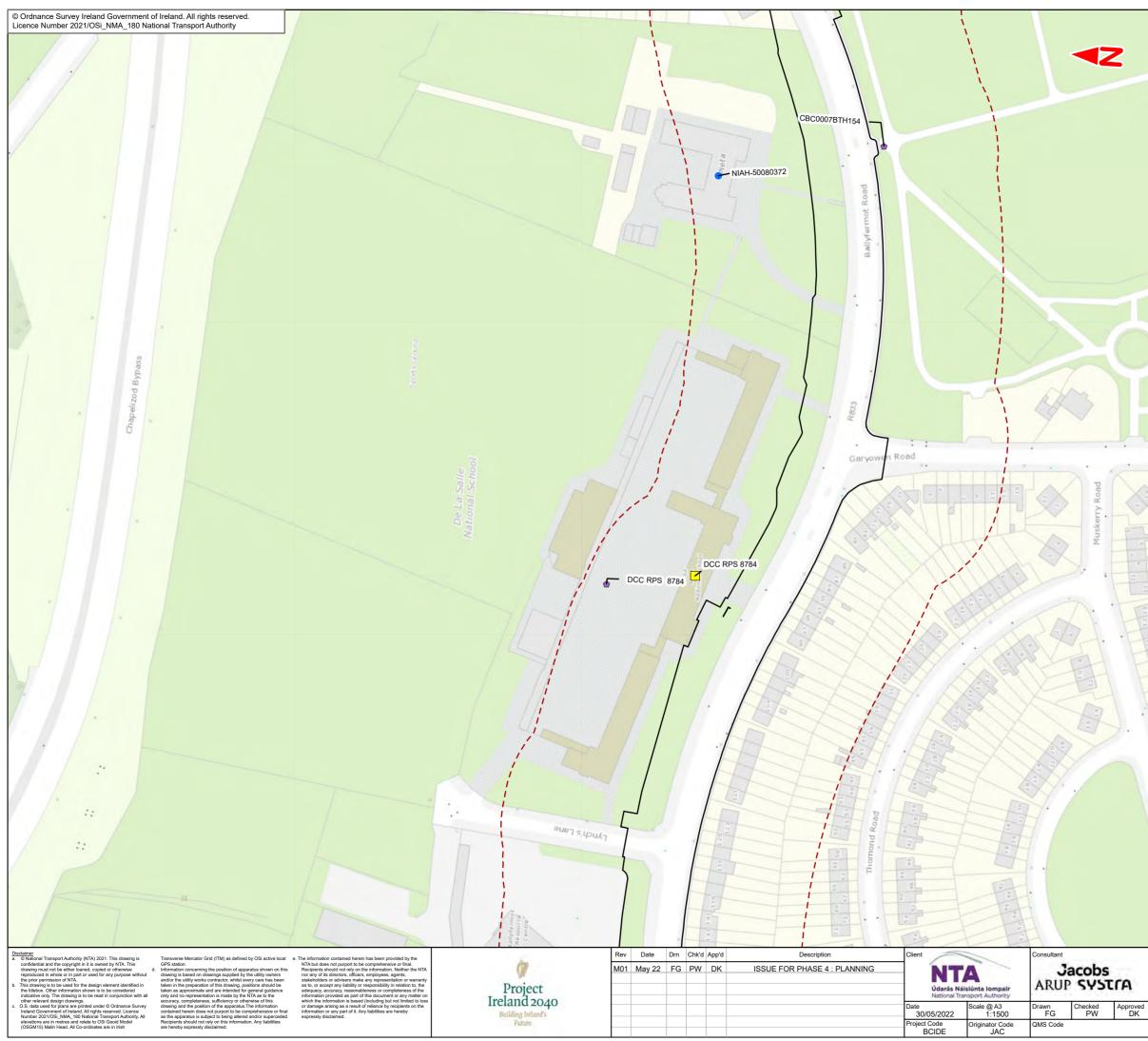


Ballyfermot	Image: store in the store
/	II 50m Study Area
	 Architectural Heritage Sites
1	National Inventory of Architectural Heritage (NIAH)
2 43 143 2 43 143 1 2 43 143 1 1 1 1 1 1 1 1 1 1 1 1 1	
	This drawing is not to be used in whole or in part other than for the intended purpose and project as defined on this drawing. Contains Irish Public Sector Data licensed under a Creative Commons Attribution 4.0 International (CC BY 4.0) licence
	0 10 20 30 40 50 m BAR SCALE
	Programme Title BUSCONNECTS DUBLIN
	CORE BUS CORRIDORS INFRASTRUCTURE WORKS Drawing Title Liffey Valley to City Centre Core Bus Corridor Scheme Figure 16.1 Architectural Heritage
DK	Drawing File Name Sheet Number Status Rev

_		10 01 24		10101
	BCIDE-JAC-ENV AH-0007 XX 00-DR-GG-0010	10 of 24	Δ	M01
	Drawing File Name	Sheet Number	Status	Rev



and a	Branchard Glasherm
10000	and the second sec
Colicon"	Ashtown Dro
P	rp enter stown Toll Cabra
	PHOENIX PARK
1-	2 Paimer ston
	Chap elizod Islan dbridge
	ALL
	stown Inchicore Dolphins Barn
	Bluebell Crumlin Harolds
	Fox & Geese Cross
FL	Q on dalkin Rath
	Walkinstown Greenhills
T	Kimmage
	Legend :
	Liffey Valley to City Centre Core Bus Corridor Scheme
11	50m Study Area
H	National Inventory of Architectural Heritage (NIAH)
	Record of Protected Structures
1999	
~~~	
· · ·	
-	
4	
*	
>	
7	
1	
IN	
- Lanon	
ounte	
a and a second s	
$\leq //$	
here	This drawing is not to be used in whole or in part other than for the intended surgeon
	This drawing is not to be used in whole or in part other than for the intended purpose and project as defined on this drawing. Contains Irish Public Sector Data licensed under a Creative Commons Attribution 4.0 International (CC BY 4.0) licence
Ve	
• • •	0 10 20 30 40 50 m
	BAR SCALE
/	
	BUSCONNECTS DUBLIN CORE BUS CORRIDORS INFRASTRUCTURE WORKS
TrA	Drawing Title Liffey Valley to City Centre Core Bus Corridor Scheme
Approved	Figure 16.1 Architectural Heritage
DK	Drawing File Name Sheet Number Status Rev
	BCIDE-JAC-ENV_AH-0007_XX_00-DR-GG-0011 11 of 24 A M01



M50 Ashtown	
Toll Cabra	DH
Palmer ston Price With the Chap elizod Islan dbridge	D
stown Inchicore Dolphins Barn Fox & Geese Bluebell Crumlin Harol Cross	
Clondalkin Walkinstown Greenhills Kimmage	at
Legend :	
Liffey Valley to City Centre Core Bus Corridor Scheme	
50m Study Area	
Architectural Heritage Sites	
National Inventory of Architectural Heritage (NIAH)     Record of Protected Structures	



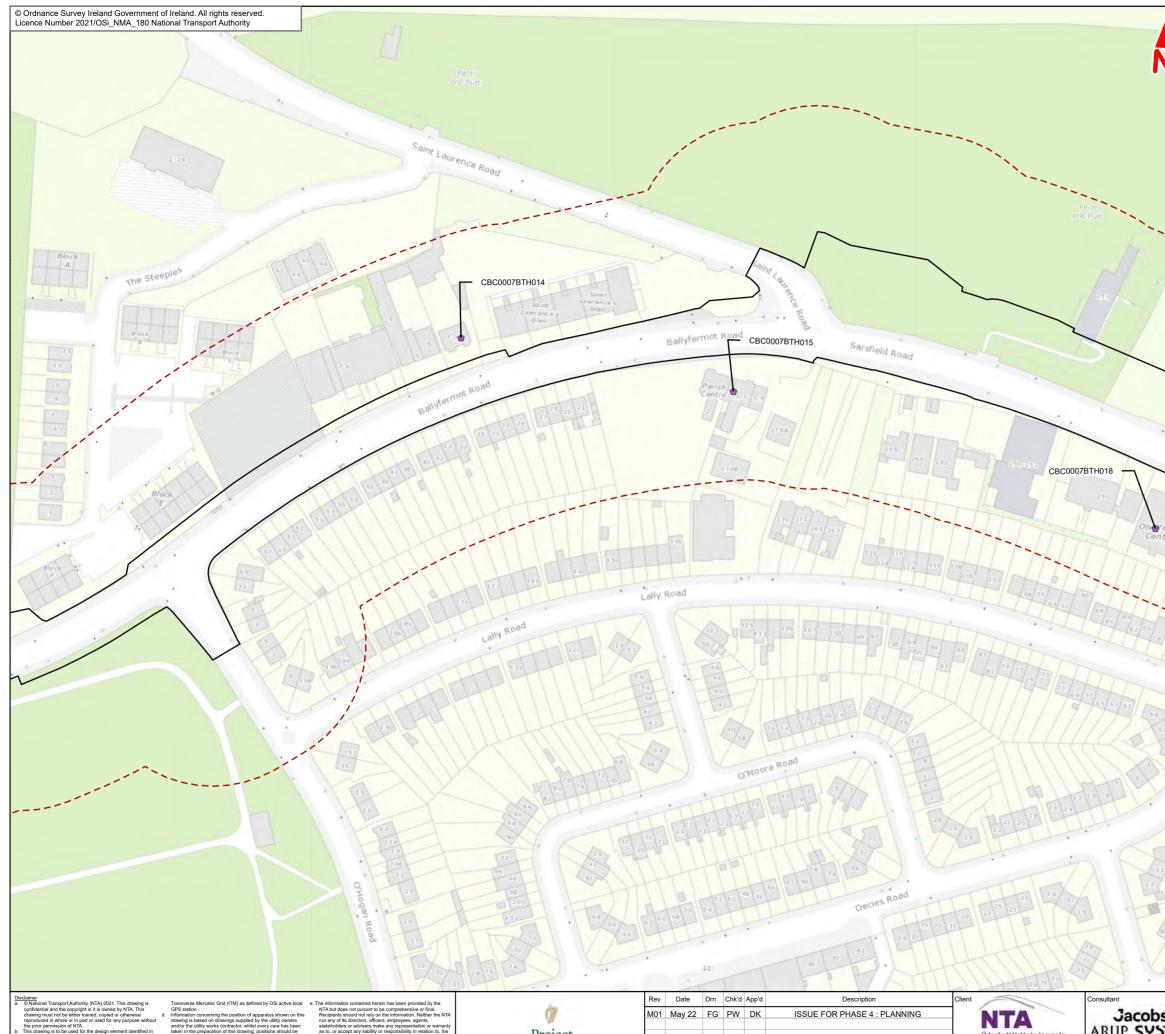
BAR SCALE

### Title BUSCONNECTS DUBLIN CORE BUS CORRIDORS INFRASTRUCTURE WORKS

Programme Title

Drawing Title

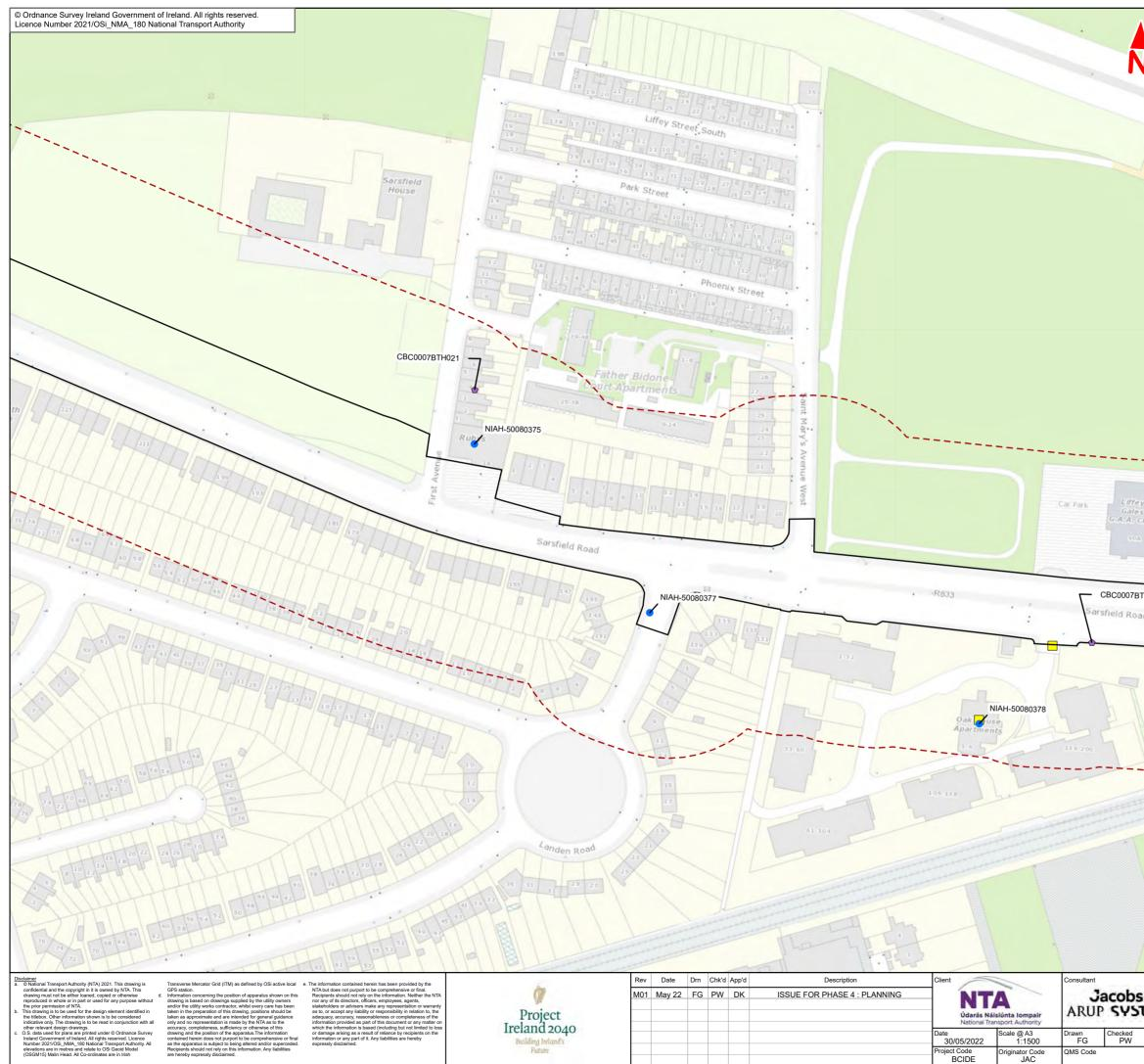
Drawing File Name BCIDE-JAC-ENV AH-0007 XX 00-DR-GG-0012	Sheet Number	Status A	Rev M01
	12 01 24	Γ.	IVIOI



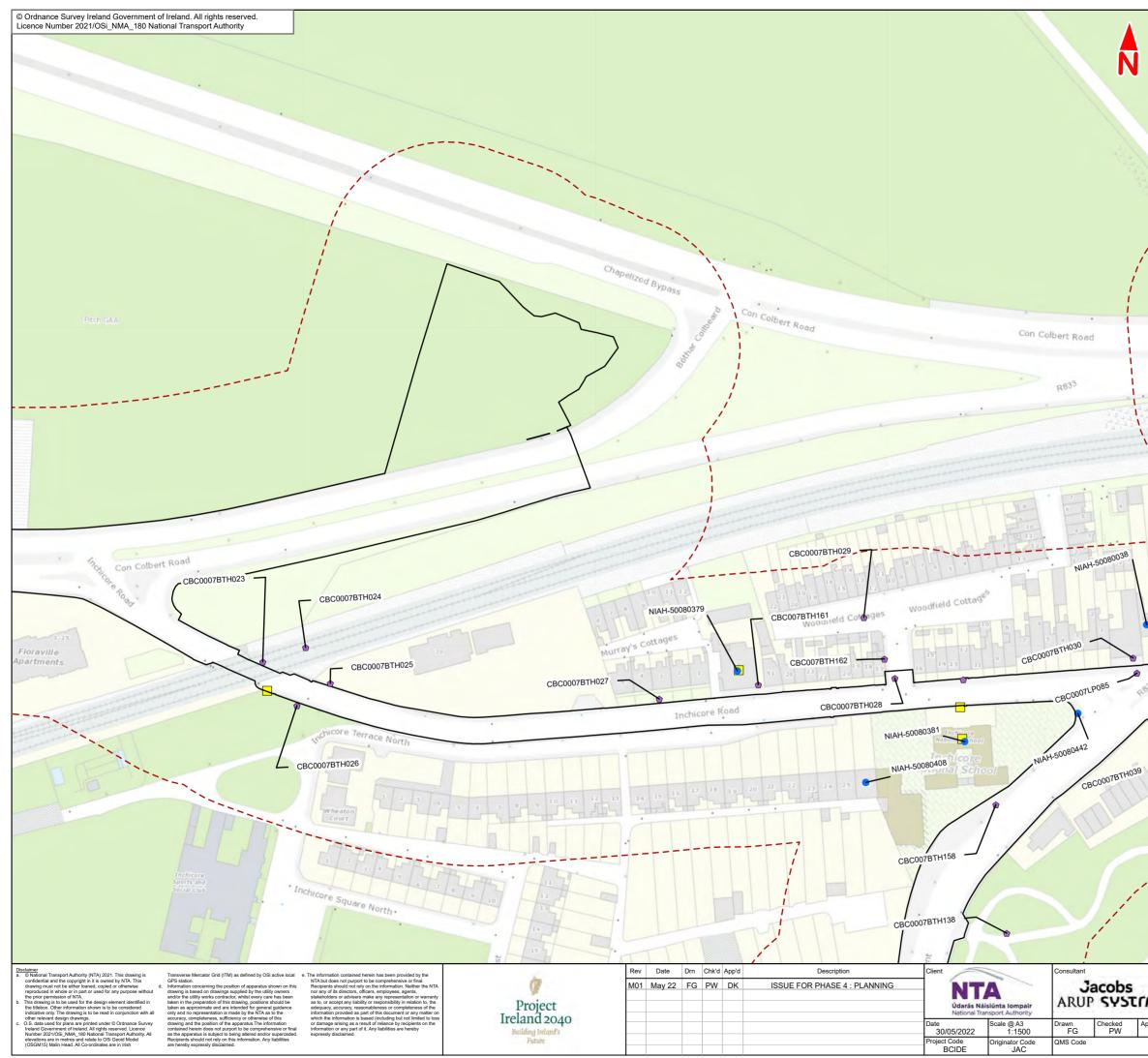
confidential and the copyright in it is owned by NTA. This	
drawing must not be either loaned, copied or otherwise	d.
reproduced in whole or in part or used for any purpose without	
the prior permission of NTA.	
This drawing is to be used for the design element identified in	
the titlebox. Other information shown is to be considered	
indicative only. The drawing is to be read in conjunction with all	
other relevant design drawings.	
O.S. data used for plans are printed under © Ordnance Survey	
Ireland Government of Ireland. All rights reserved. Licence	
Number 2021/OSi NMA 180 National Transport Authority. All	
elevations are in metres and relate to OSi Geoid Model	
(OCCM45) Malia Lland, All Calendinates are in high	

Ø	
Project	
Ireland 2040	
Building Ireland's Future	

Bellyfermot Read CBC0007BTH015			R fren 223	Dratic rise       MSO/MS       Oras         Image: Stown       Ashtown       Cabra         Palmer ston       PHOE NIX PLIKK       Display of the store of
Ballyfermot Road CBC0007BTH015 Sarsfield Road	-			50m Study Area
Dave -				Architectural Heritage Sites
279A 265 263 261 279 279 279 279 269 267 120 116 118 114 110 1 18 114 110		00252 CBC0007	BTH018 250 Oliver outh Centre	
		-11	8.8 8.4	
$ \begin{array}{cccccccccccccccccccccccccccccccccccc$	85 83 79 01 79 01 22 22	77 75 73 71 60 60 60 60 60 60 60 60 60 60 60 60 60		
56 54 54 46 46 46 CONTRACTOR CONTRACTOR STATE	25 23	21 19 17		This drawing is not to be used in whole or in part other than for the intended purpose
2 60 58	29	PIL	- And the	This drawing is not to be used in whole or in part other than for the intended purpose and project as defined on this drawing. Contains Irish Public Sector Data licensed under a Creative Commons Attribution 4.0 International (CC BY 4.0) licence
	111	HHT	23 70-1	0 10 20 30 40 50 m
8 8 .	TTH	111X		BAR SCALE
FI FI FI KATI	2 H	69 71 73	2.1	
Rev         Date         Dm         Chk'd         App'd         Description           M01         May 22         FG         PW         DK         ISSUE FOR PHASE 4 : PLANNING	Client		Consultant	Programme Title BUSCONNECTS DUBLIN CORE BUS CORRIDORS INFRASTRUCTURE WORKS
INGT MAY 22 TO THE DR ISSUE FOR FRASE 4. PLANNING	Údarás Ná National Tra	A Islúnta Iompair Insport Authority	Jacobs ARUP SYSTIA	Drawing Title Liffey Valley to City Centre Core Bus Corridor Scheme Figure 16.1 Architectural Heritage
	Date 30/05/2022	Scale @ A3 1:1500	Drawn Checked Approved FG PW DK	
	Project Code BCIDE	Originator Code JAC	QMS Code	Drawing File Name         Sheet Number         Status         Rev           BCIDE-JAC-ENV_AH-0007_XX_00-DR-GG-0013         13 of 24         A         M01

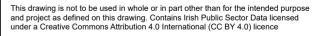



	Drankting of the solution of th
	Architectural Heritage Sites
	National Inventory of Architectural Heritage (NIAH)
	Record of Protected Structures
Y S	
Club	
TH022	
ad	
Flo	
-+	
	This drawing is not to be used in whole or in part other than for the intended purpose
1	and project as defined on this drawing. Contains Irish Public Sector Data licensed under a Creative Commons Attribution 4.0 International (CC BY 4.0) licence
	0 10 20 30 40 50 m
	BAR SCALE
5	CORE BUS CORRIDORS INFRASTRUCTURE WORKS
Tra	Drawing Title Liffey Valley to City Centre Core Bus Corridor Scheme Figure 16.1
Approved DK	Architectural Heritage
	Drawing File Name         Sheet Number         Status         Rev           BCIDE-JAC-ENV_AH-0007_XX_00-DR-GG-0014         14 of 24         A         M01



	M50 Ashtown Toll Cabra
	2 Palmer ston PHOENIX PIRK Chap elizod Islan dbridge
and a series	stown Inchicore Dolphins Barn Fox & Geese Bluebell Crumlin Harolds Cross
1	Condalkin Walkinstown Greenhills
	Legend :
	Liffey Valley to City Centre Core Bus Corridor Scheme

- Architectural Heritage Sites
   National Inventory of Architectural Heritage (NIAH)
- Record of Protected Structures





BAR SCALE

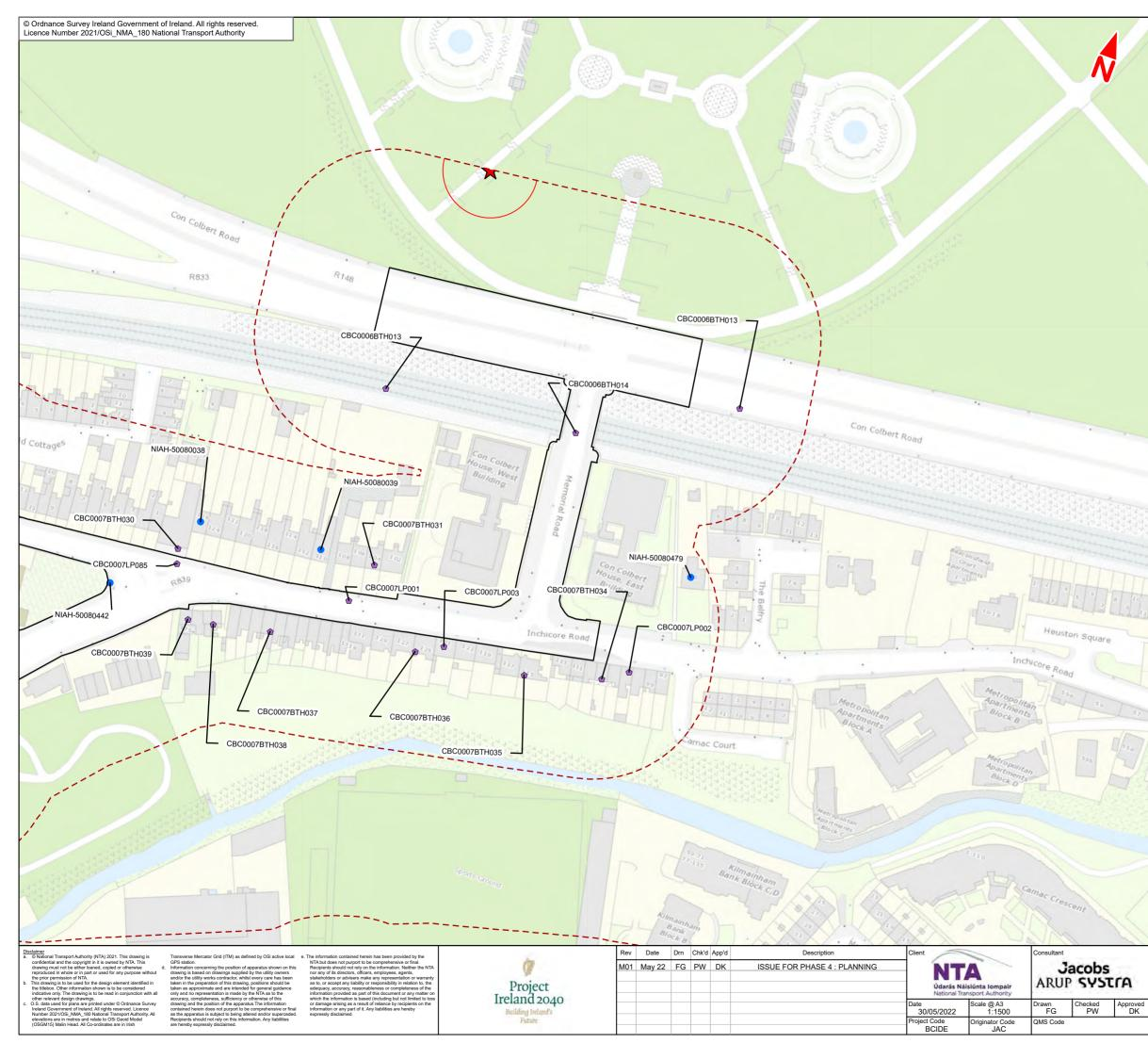
#### Programme Title BUSCONNECTS DUBLIN CORE BUS CORRIDORS INFRASTRUCTURE WORKS

C	ra
	Approved DK

Drawing Title

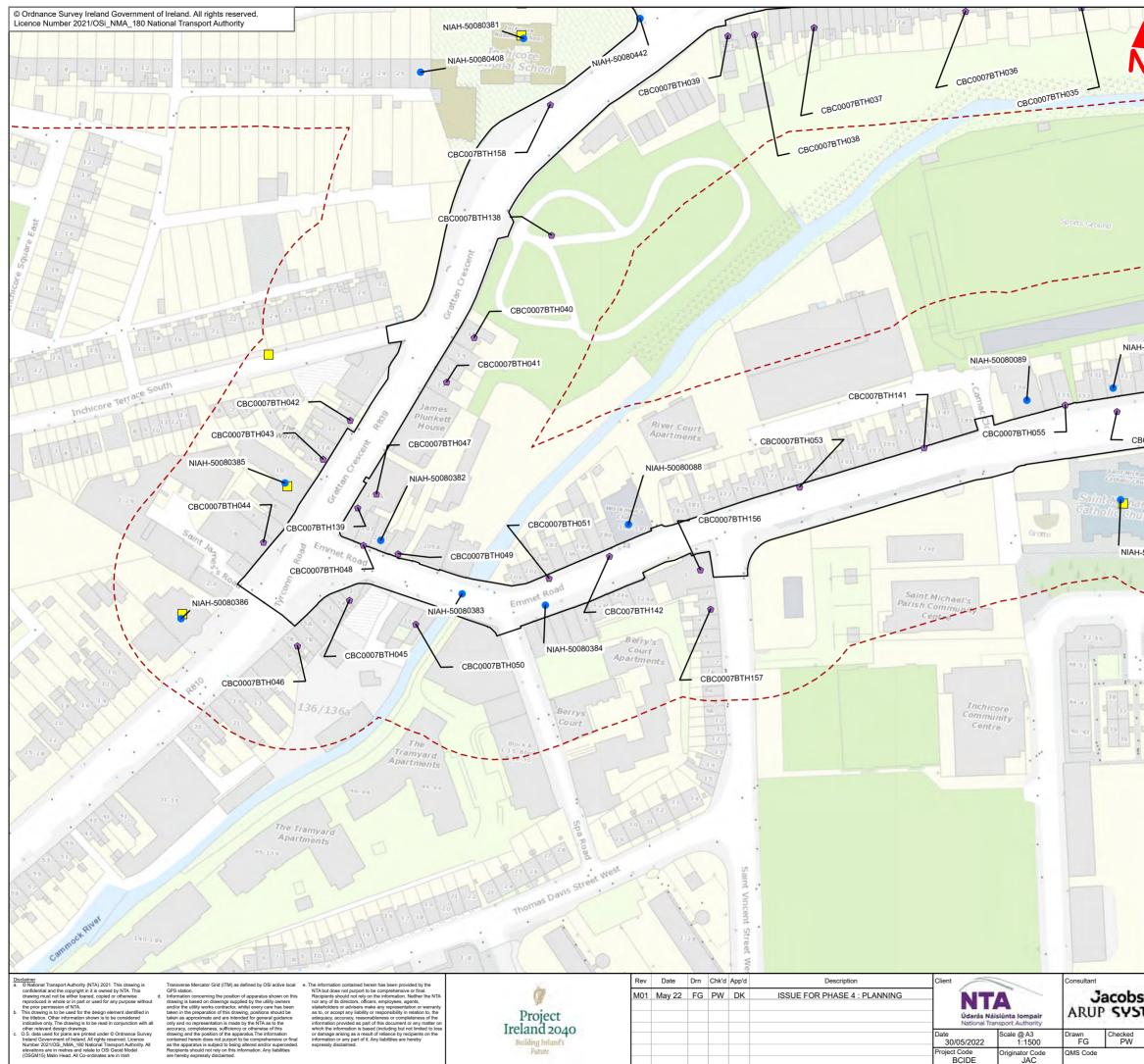
Liffey Valley to City Centre Core Bus Corridor Scheme
Figure 16.1
Architectural Heritage
Architectural Heritage

Drawing File Name	Sheet Number		Rev
BCIDE-JAC-ENV_AH-0007_XX_00-DR-GG-0015	15 of 24	A	M01

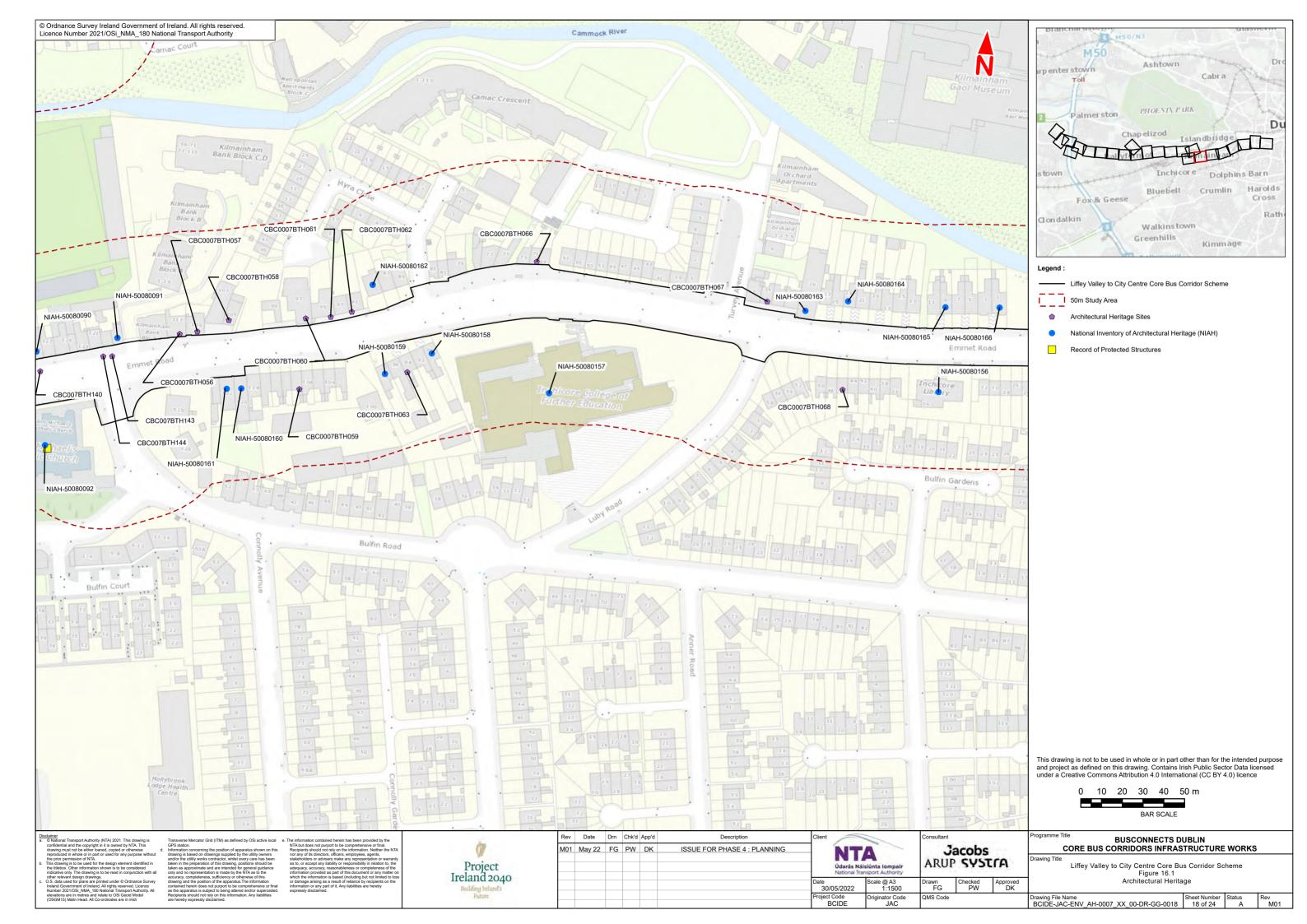


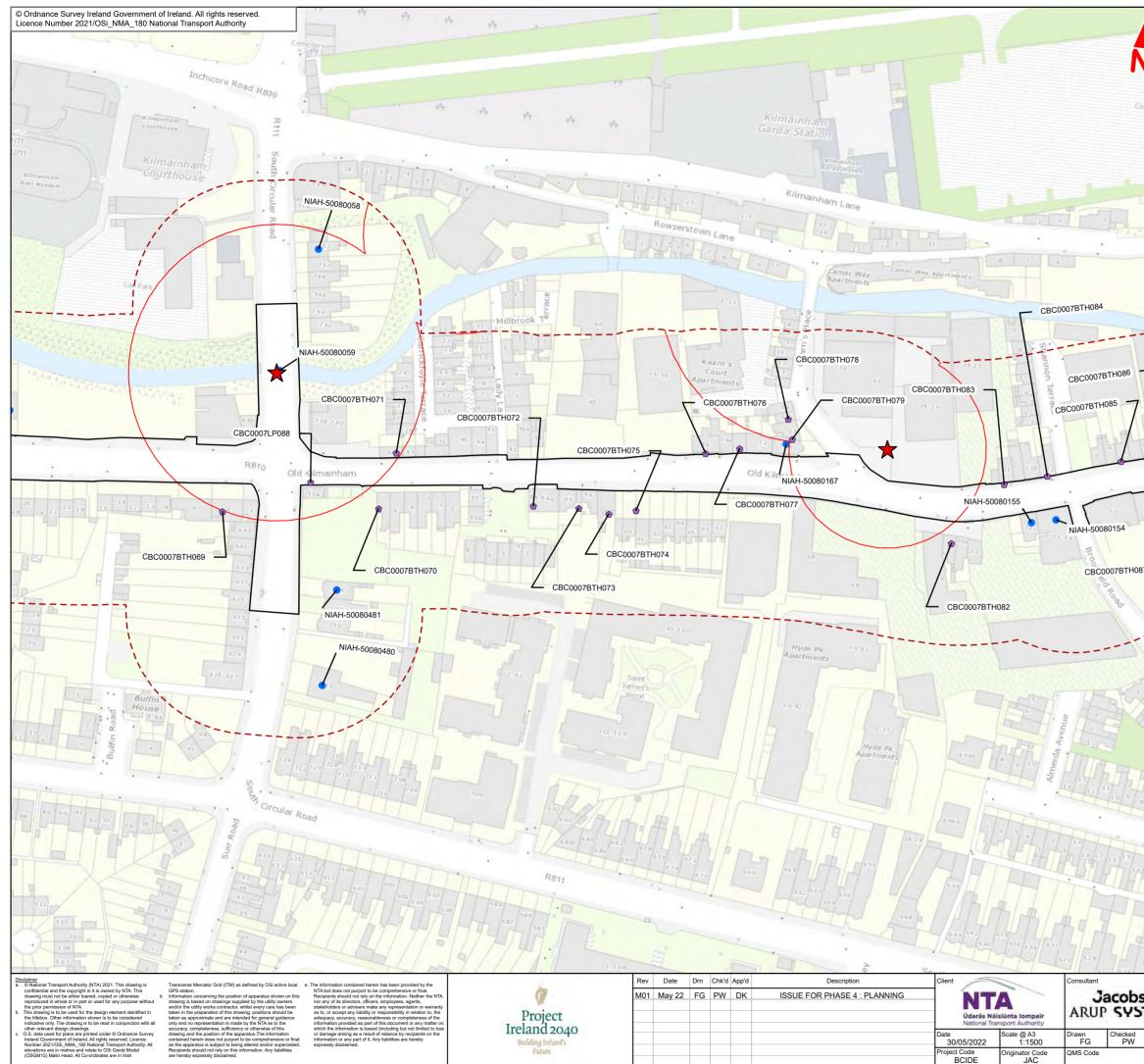
	Blanchar determine
	M50
/	Ashtown Dro
	Toll Cabra
	Palmer ston PHOENIX PARK
	Chapelizod Lelandbridge
	The stand islandbridge
	CALL MILLER
	stown Inchicore Dolphins Barn
	Fox & Geese Bluebell Crumlin Harolds Cross
	Ponde otter
/	Condalkin Walkinstown
5	Greenhills Kimmage
	and a show out of
	Legend :
	Liffey Valley to City Centre Core Bus Corridor Scheme
	50m Study Area
	Architectural Heritage Sites
	RMP/SMR Sites
	RMP/SMR Zone of Archaeological Potential
	<ul> <li>National Inventory of Architectural Heritage (NIAH)</li> </ul>
1 1 1 1 1 1	
ITT	
10	
hadi	
F	
57	
1	
554	
ZH	
14	
1	
>	This drawing is not to be used in whole or in part other than for the intended purpose
	and project as defined on this drawing. Contains Irish Public Sector Data licensed under a Creative Commons Attribution 4.0 International (CC BY 4.0) licence
/	0 10 20 30 40 50 m
6	
11	BAR SCALE
211	Programme Title BUSCONNECTS DUBLIN
55	CORE BUS CORRIDORS INFRASTRUCTURE WORKS
ra	Drawing Title

Drawing File Name	Sheet Number	Status	Rev
BCIDE-JAC-ENV_AH-0007_XX_00-DR-GG-0016	16 of 24	A	M01



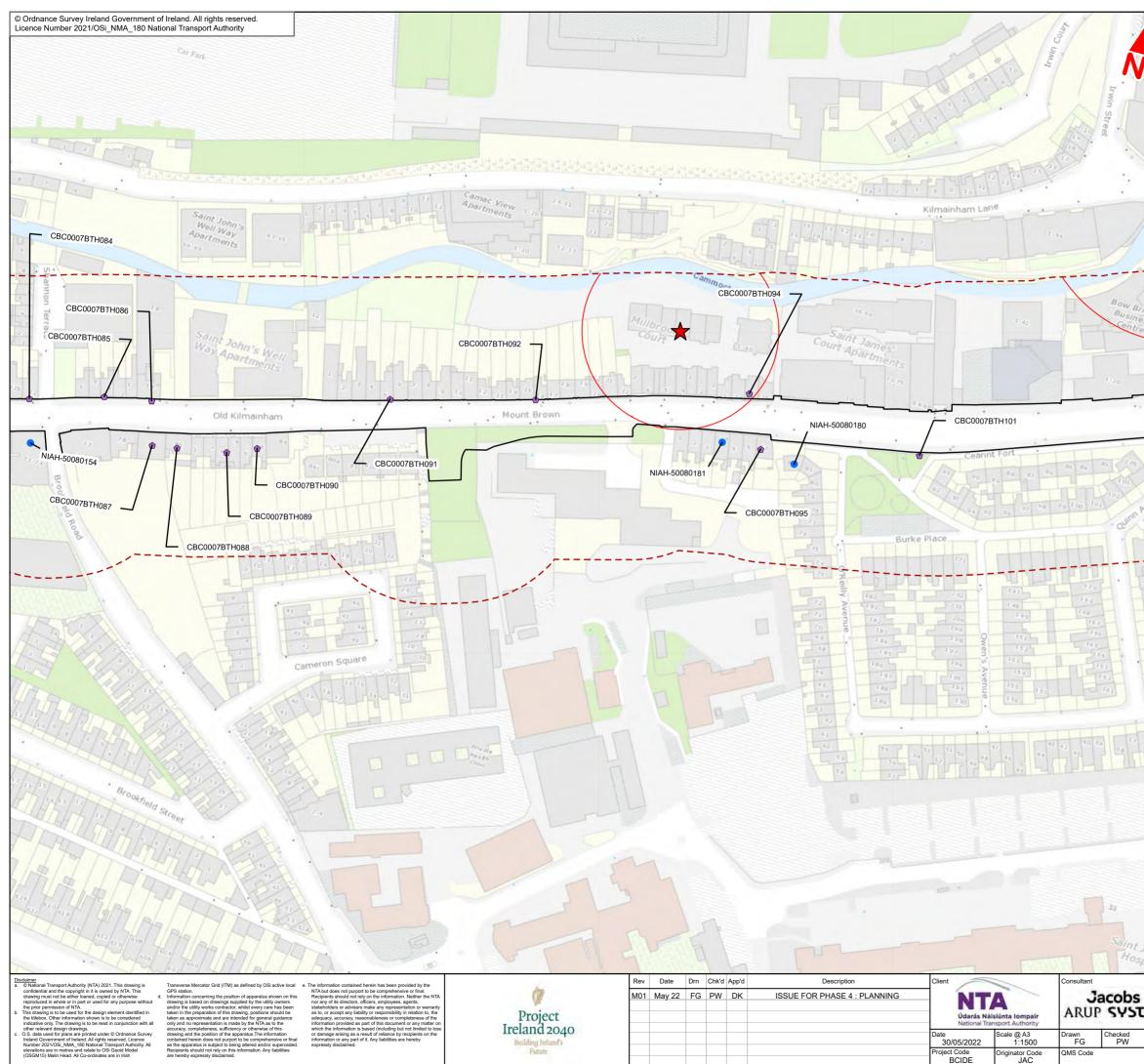
B	Blanchardstone M50/N3	19-DI	Glast	Call
	M50	-		-
	arp enter stown Ashtown	Cabra	OR H	Dro
	Toll	Cabra	IX	ANT -
and the second s		DE	$\mathbb{R}^{2}$	
-1	2 Palmerston PHOENIX P.			Du
11	Chap elizod	slandbrid	ge	
1	ALINIT	THI	In	
	stown	ore Dol	phins Ba	r D
	Bluebell	Crumi		rolds
	Fox & Geese		C	ross
	Clondalkin Walkinsto	wn		Rath
	Greenhills	Kimn	ade	2
	a shorout	KIIIII	lage	
	Legend :			
	Liffey Valley to City Centre Core Bus C	orridor Schem	ie	
-50080090	50m Study Area			
121	Architectural Heritage Sites			
123	<ul> <li>National Inventory of Architectural Heri</li> </ul>	tage (NIAH)		
	Record of Protected Structures			
C007BTH140				
2				
Irch				
el/s				
rah				
-50080092				
1 1				
1				
1.4				
1				
Bulfin				
C35 20031				
32				
	This drawing is not to be used in whole or in part o and project as defined on this drawing. Contains Ir			
	under a Creative Commons Attribution 4.0 Internal	tional (CC BY	4.0) licence	
	0 10 20 30 40 5	50 m 1		
	BAR SCALE	1		
	Programme Title			
	BUSCONNECTS D CORE BUS CORRIDORS INFRAS		WORKS	
TrA	Drawing Title Liffey Valley to City Centre Core Bu	s Corridor Sc	cheme	
Approved DK	Figure 16.1 Architectural Herita	ge		
	Drawing File Name BCIDE-JAC-ENV AH-0007 XX 00-DR-GG-0017	Sheet Number 17 of 24	Status A	Rev M01





A	Branchard Glashevin
	M50
	Ashtown Dro
	Toll Cabra
ar Park	
A FOIK	2 Palmerston PHOENIX PARK
	Chapelizod La La dhuidae
	A A A A A A A A A A A A A A A A A A A
	stown Inchicore Dolphins Barn Bluebell Crumlin Harolds
	Fox & Geese Bluebell Crumlin Harolds Cross
	Gondalkin Rath
Sai	Walkinstown Greenhills
W Apa	Kimmage
59-69	Legend :
F	Liffey Valley to City Centre Core Bus Corridor Scheme
	Som Study Area
1.0	Architectural Heritage Sites
	RMP/SMR Sites
	RMP/SMR Zone of Archaeological Potential
	National Inventory of Architectural Heritage (NIAH)
1471	
78 P	
ELL-	
_	
37	
1	
-	
6	
A	
3	
4475	
200	
BUT	
165	
13 12	
1/1/10	This drawing is not to be used in whole or in part other than for the intended purpose
DI LI	and project as defined on this drawing. Contains Irish Public Sector Data licensed under a Creative Commons Attribution 4.0 International (CC BY 4.0) licence
1401	0 10 20 30 40 50 m
4711	BAR SCALE
	Programme Title BUSCONNECTS DUBLIN
TrA	CORE BUS CORRIDORS INFRASTRUCTURE WORKS Drawing Title
action into	Liffey Valley to City Centre Core Bus Corridor Scheme Figure 16.1
Approved DK	Architectural Heritage

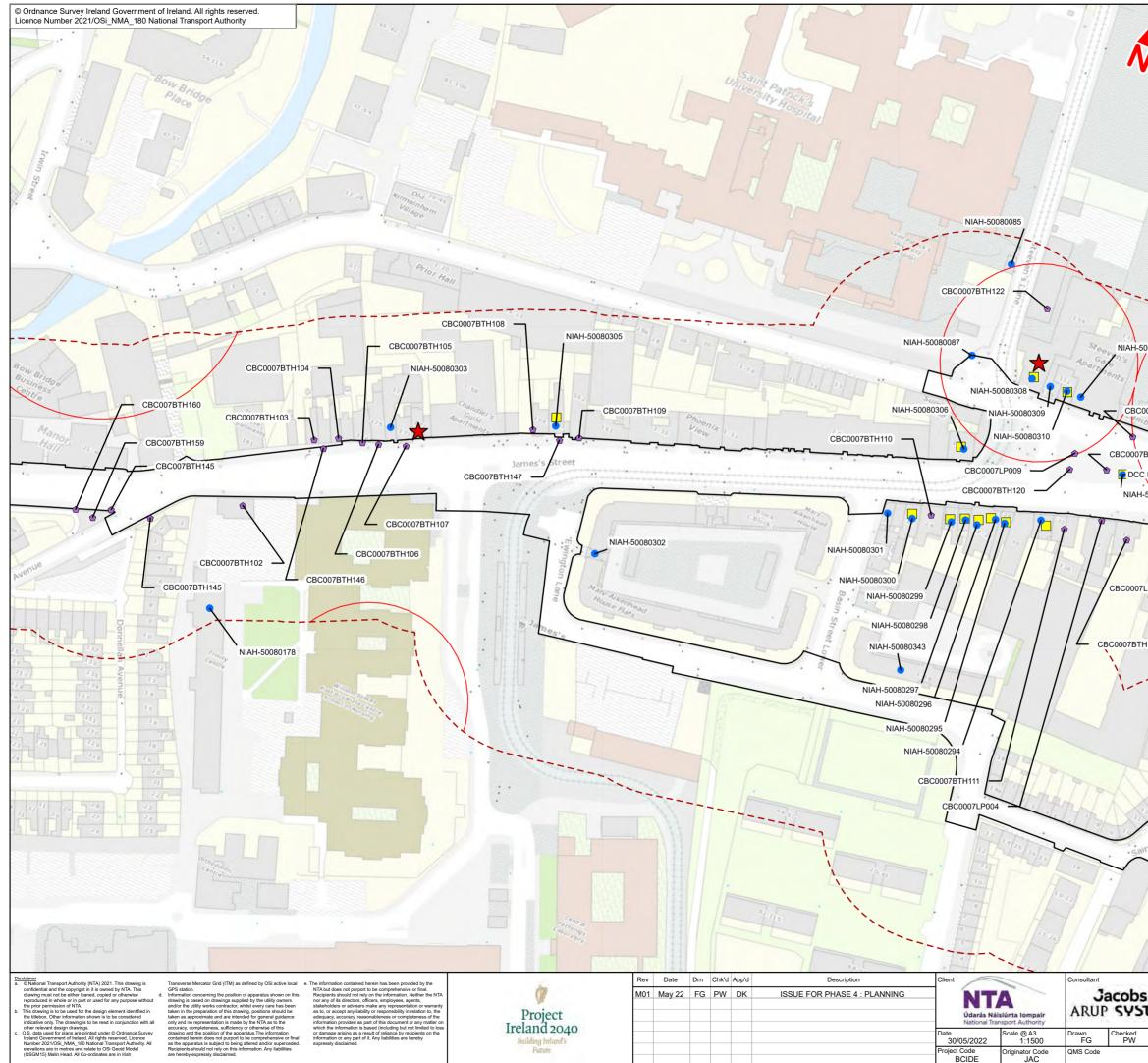
Drawing File Name	Sheet Number	Status	Rev
BCIDE-JAC-ENV_AH-0007_XX_00-DR-GG-0019	19 of 24	A	M01



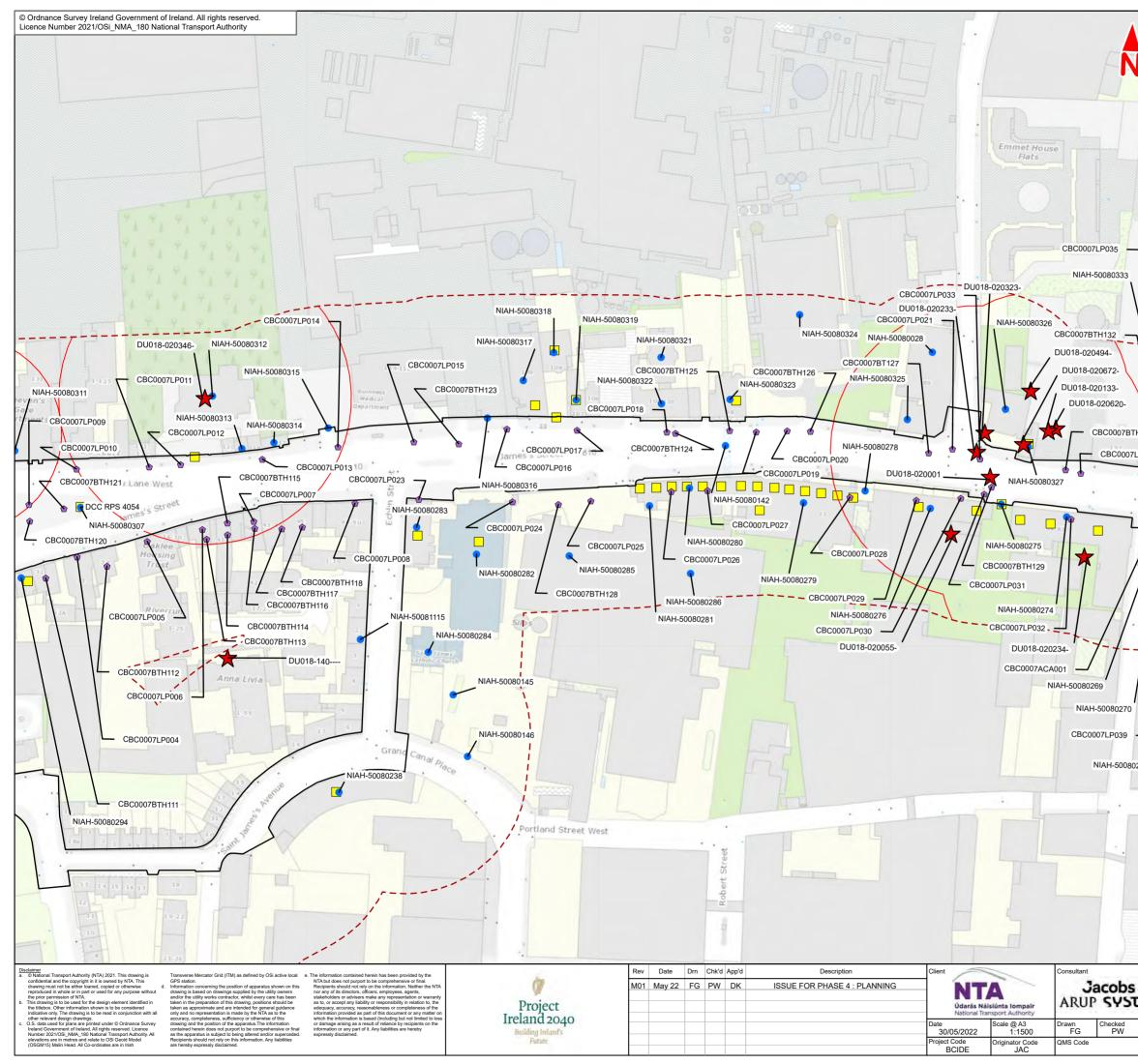
	Dianchar development M50 Ashtown Toll Cabra PHOENIX PIRK Chap elizod Chap elizod Chap elizod Stown Fox & Geese Clondalkin Walkinstown Greenhills Kimmage
	and an allow outp
ridge ess	Legend : Liffey Valley to City Centre Core Bus Corridor Scheme
•	50m Study Area
Manor	Architectural Heritage Sites
Hall	RMP/SMR Sites
x	RMP/SMR Zone of Archaeological Potential
	<ul> <li>National Inventory of Architectural Heritage (NIAH)</li> </ul>
2	
5/	
Avenue	
Ave	
TH	
115	
117	
12.0	
120	
122	
129	
•••	
35 33	
î III	
	This drawing is not to be used in whole or in part other than for the intended purpose and project as defined on this drawing. Contains Irish Public Sector Data licensed
	under a Creative Commons Attribution 4.0 International (CC BY 4.0) licence 0 10 20 30 40 50 m
2-	
James's Pital	BAR SCALE
	Programme Title BUSCONNECTS DUBLIN CORE BUS CORRIDORS INFRASTRUCTURE WORKS
TA	Drawing Title Liffey Valley to City Centre Core Bus Corridor Scheme
Approved	Figure 16.1 Architectural Heritage
DK	

 Drawing File Name
 Sheet Number
 Status
 Rev

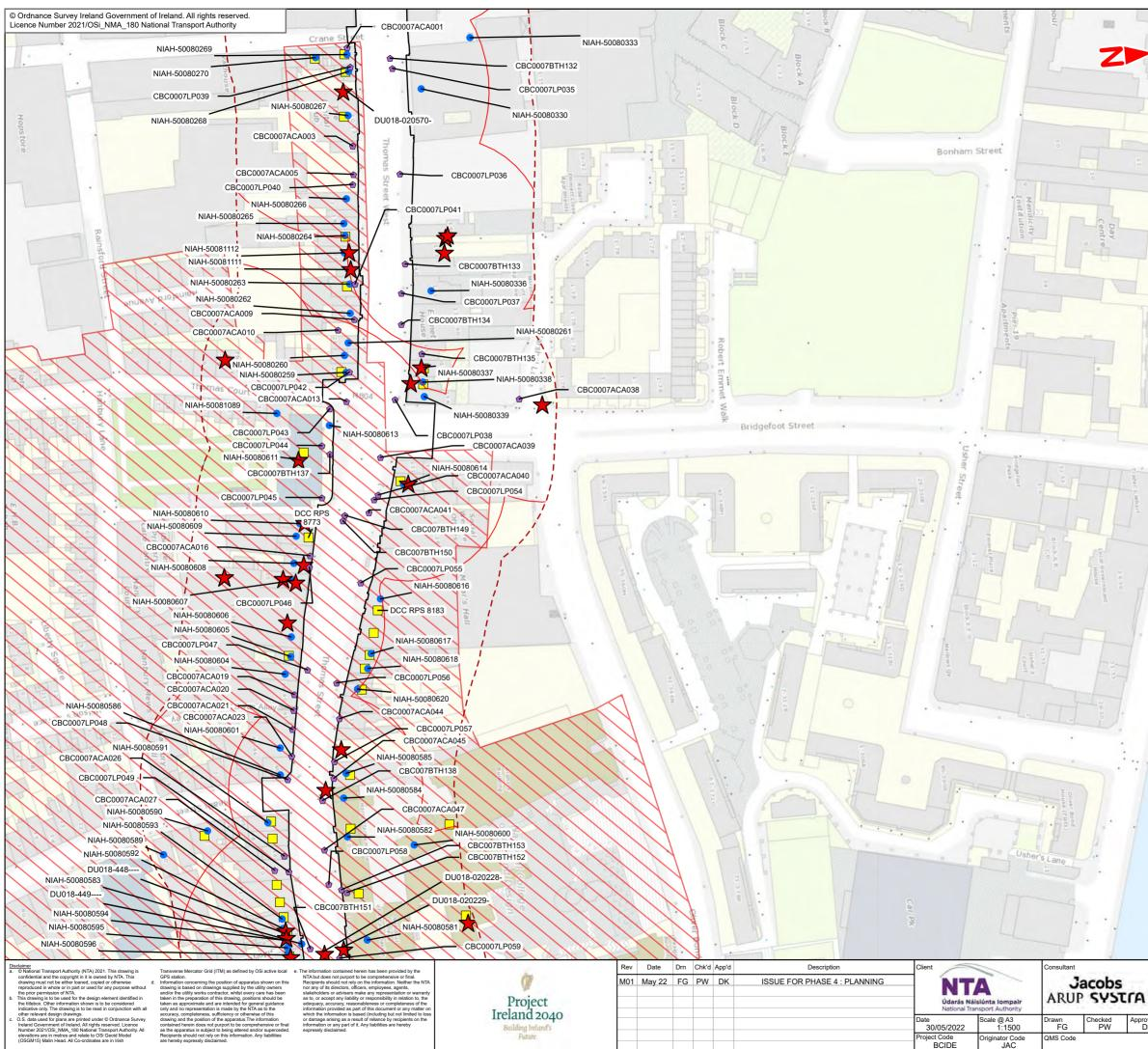
 BCIDE-JAC-ENV_AH-0007_XX_00-DR-GG-0020
 20 of 24
 A
 M01



4	Blanchardstocking Glasherm		
	M50		
1	Ashtown Dro		
	Toll Cabra		
	Palmer ston PHOENIX PARK		
	Chapelizod Lebodbildge		
	A Strandbridge		
	V- PHILIP		
	stown Inchicore Dolphins Barn Bluebell Crumlin Harolds		
	Fox & Geese Bluebell Crumlin Harolds Cross		
	Qondalkin Rathe		
	Walkinstown Greenhills		
	Kimmage		
	Legend :		
1-	Liffey Valley to City Centre Core Bus Corridor Scheme		
	L 50m Study Area		
0080311	Architectural Heritage Sites		
	RMP/SMR Sites		
275	RMP/SMR Zone of Archaeological Potential		
0007LP010	National Inventory of Architectural Heritage (NIAH)		
Court	Record of Protected Structures		
BTH121 .			
RPS 4054			
50080307			
Hockle			
Trust			
- Dear			
Riverrun			
P 1-25			
1112			
The			
1			
The state			
2 AL			
Un			
1 is A			
nt James's A			
7			
K	This drawing is not to be used in whole or in part other than for the intended purpose		
	and project as defined on this drawing. Contains Irish Public Sector Data licensed under a Creative Commons Attribution 4.0 International (CC BY 4.0) licence		
N	0 10 20 30 40 50 m		
7	BAR SCALE		
/			
	Programme Title BUSCONNECTS DUBLIN CORE BUS CORRIDORS INFRASTRUCTURE WORKS		
TrA	Drawing Title Liffey Valley to City Centre Core Bus Corridor Scheme		
Approved	Figure 16.1 Architectural Heritage		
DK	ļ, <u>, , , , , , , , , , , , , , , , </u>		



R	Ashtown Cabra M50 Ashtown Cabra PHOE NIX P IRK Chap elizod Islan dbridge Chap elizod Islan dbridge Chap elizod Islan dbridge Fox & Geese Bluebell Crumlin Harolds Cross Clon dalkin Walkinstown Greenhills Kingmage
H131	Legend :         Liffey Valley to City Centre Core Bus Corridor Scheme         50m Study Area         S0m Atudy Area         Architectural Heritage Sites         RMP/SMR Sites         RMP/SMR Zone of Archaeological Potential         National Inventory of Architectural Heritage (NIAH)         Record of Protected Structures         Architectural Conservation Areas
268	
H	This drawing is not to be used in whole or in part other than for the intended purpose and project as defined on this drawing. Contains Irish Public Sector Data licensed under a Creative Commons Attribution 4.0 International (CC BY 4.0) licence 0 10 20 30 40 50 m BAR SCALE
	CORE BUS CORRIDORS INFRASTRUCTURE WORKS
Approved DK	Liffey Valley to City Centre Core Bus Corridor Scheme Figure 16.1 Architectural Heritage
	Drawing File Name         Sheet Number         Status         Rev           BCIDE-JAC-ENV_AH-0007_XX_00-DR-GG-0022         22 of 24         A         M01



5	Branc	Har adouting GI	datieviti
1	1	M50/N3	
	arpenter	A shaharan	Dro
15.	rpenter	Toll Cabra	Canto
	I	Here to	XU
4	2	Palmerston PHOENIX PARK	- Sty
1:		Chap elizod	Du
5	×	ALLALLALLA	10
	stown	Inchicore Dolphins	Barn
		Fox & Geese Bluebell Crumlin	Harolds Cross
	Cl on dal	lkin	Rath
	-	Walkinstown Greenhills	SEV.
1	17	Kimmage	$\Lambda - \cdot$
	Legend :		
1		Liffey Valley to City Centre Core Bus Corridor Scheme	
1	000	50m Study Area	
14		Architectural Heritage Sites	
8	$\star$	RMP/SMR Sites	
1		RMP/SMR Zone of Archaeological Potential	
	•	National Inventory of Architectural Heritage (NIAH)	
		Record of Protected Structures	
		Architectural Conservation Areas	
3			
whard			
:			
1+			
1.			
20			
Usher's Quay			
Qua			
4			
7			
: 1			
1			

This drawing is not to be used in whole or in part other than for the intended purpose and project as defined on this drawing. Contains Irish Public Sector Data licensed under a Creative Commons Attribution 4.0 International (CC BY 4.0) licence



Title BUSCONNECTS DUBLIN CORE BUS CORRIDORS INFRASTRUCTURE WORKS

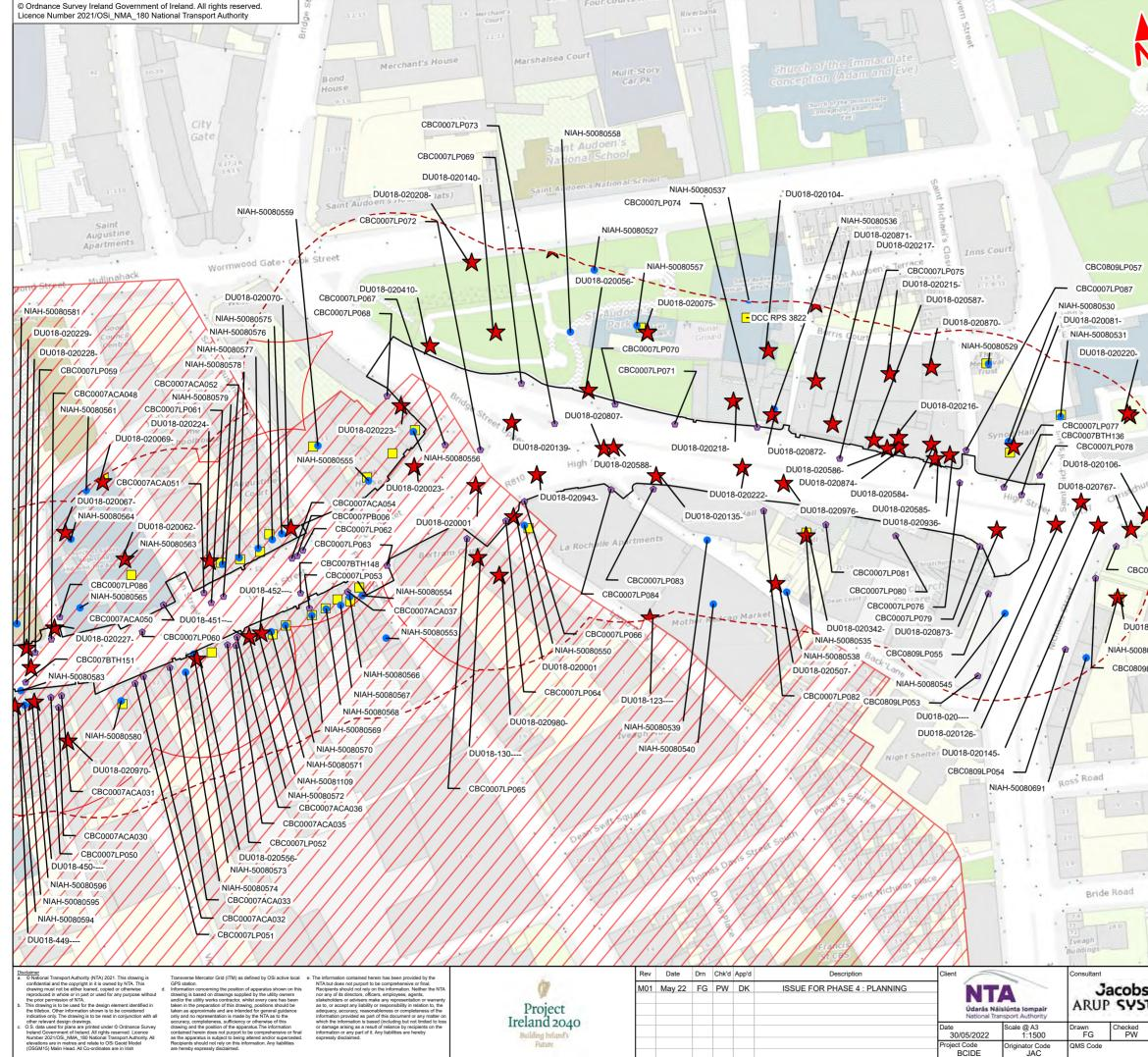


Approved DK

Programme Title

Drawing Title

Drawing File Name BCIDE-JAC-ENV_AH-0007_XX_00-DR-GG-0023	Status A	Rev M01



2	Blanchal docesh
	M50
	Ashtown Dro Toll Cabra
Dublin Ci	
Council	Palmerston PHOENIX PARK
	Du
	A Strandbridge
2	Ver Plant Plant
	stown Inchicore Dolphins Barn Bluebell Crumlin Harolds
	Fox & Geese Bluebell Crumlin Harolds Cross
	Gondalkin Walkinstown Rath
	Greenhills
	Kimmage
	Legend :
	Liffey Valley to City Centre Core Bus Corridor Scheme
	Som Study Area     Architectural Heritage Sites
Ghristeh Cathed	RMP/SMR Sites
	RMP/SMR Zone of Archaeological Potential
	National Inventory of Architectural Heritage (NIAH)
N.	Record of Protected Structures
-	Architectural Conservation Areas
ch place	
1	
T	
1009010155	
m	
3-020085-	
0534	
LP056 Vie	
/	
-	
<	
6 7	
I IV	
	This drawing is not to be used in whole or in part other than for the intended purpose and project as defined on this drawing. Contains Irish Public Sector Data licensed
	under a Creative Commons Attribution 4.0 International (CC BY 4.0) licence 0 10 20 30 40 50 m
	BAR SCALE
	Programme Title BUSCONNECTS DUBLIN CORE BUS CORRIDORS INFRASTRUCTURE WORKS
TrA	Drawing Title Liffey Valley to City Centre Core Bus Corridor Scheme
Approved	Figure 16.1 Architectural Heritage
DK	Drawing File Name Sheet Number Status Rev BCIDE-JAC-ENV_AH-0007_XX_00-DR-GG-0024 24 of 24 A M01